NEWBURGH NEWS OF NOTE





The Town of Newburgh has partnered with HWC Engineering to develop an updated

Comprehensive Plan to guide the Town's growth and development for the next ten (10) years. The Comprehensive Plan will define the community's vision and goals for the future and will provide strategies that will assist community leaders in accomplishing those goals. The success of a comprehensive plan lies in public engagement and achieving a consensus on what key challenges should be addressed and how the community should look in the future. Receiving input from Newburgh residents and businesses not only assists town leaders in determining what is most important for Newburgh, but also begins to create a foundation of community support that ensures successful implementation.

We need your input for our comprehensive plan!

Help us create a vision for the town's future by filling out the survey via the link below.

https://www.surveymonkey.com/r/destinationnewburgh

To learn more about our planning process, other ways you can provide input, and additional opportunities for engagement: visit our website at

https://www.destinationnewburgh.com/



Spring 2023

Town of Newburgh

TOWN COUNCIL

Steve Shoemaker
Allyson Shelby
Stacie Krieger
Anne Rust Aurand
Leanna Hughes

District II
District III
District IV
Council at Large

CLERK-TREASURER

Nannette Angel 812-853-7111 Louann Woodford Deputy

TOWN MANAGER

Christy Powell 812-853-3578

FACILITIES COORDINATOR

Andrea Balboni 812-853-1729

ZONING ADMINISTRATOR

Tavi Wydicks 812-853-2728

BUILDING INSPECTOR

Gerald Bowser 812-480-0096

UTILITY/SEWER DEPARTMENT

Business Office 812-853-7496 Susan Helms Office Manager Russell Powell Superintendent

STREET DEPARTMENT

John Heck Superintendent

POLICE

All Needs 911

Information 812-853-1723 Eric Mitchell Chief of Police

FIRE

Emergency 911

Information 812-853-7651 Nick Donnan Fire Chief

SENIOR CENTER

529 Jefferson Street 812-853-5627

HISTORIC NEWBURGH, IN

Aurand Trailhead 812-853-2815

A NOTE FROM THE TOWN MANAGER



Let's talk trash, Newburgh – A sincere thank you to our residents for your patience while 6,000+ refuse containers were

swapped during icy conditions with minimal disruption to service. The town has received lots of feedback about the discontinuance of leaf pickup through our trash providers. During the bidding and negotiating process, interested trash service companies relayed there would no longer be anything allowed outside of the provided cans that would require drivers to exit the trucks due to increases in liability and insurance expenses. The town is looking at other options to provide this service for our residents so be on the lookout for more details about leaf and yard waste pickup coming soon.

Be in the Know - A great way to stay informed about town business is to watch the Town Council Meetings that are now being live streamed on the Town's Facebook page. The videos are stored on Facebook so you can watch the meeting as it happens or later at your convenience. Residents are also encouraged to subscribe to the Buzz in the Burgh text blast service. Text NEWBURGH to 55678 and get direct texts about local community events and important town notifications from multi-

ple community organizations. Details of the program follow in this newsletter.

Up next – Improvements continue at our parks and facilities. The town has been awarded partial funding from the Warrick County Commissioners ARPA Grant to restore the Rivertown Trail Bridge. The historic pedestrian bridge will get a fresh coat of paint and a bridge deck replacement. Park Pals also received a portion of the County's ARPA grant and will be constructing an additional shelter at Lou Dennis Community Park. Road and drainage projects will continue throughout town with Kent Drive, Dorsett Drive, and Bartlett Drive next on the priority list. If INDOT approves the town's request those roads will be under construction this summer.

Please reach out to me if you have questions or concerns. As always, I appreciate the opportunity to serve you.

Thank you,



Christy Powell Newburgh Town Manager



ELECTION OF OFFICERS

During the first Town Council meeting of 2023, Stacie Krieger was voted Town Council President. Anne Rust Aurand was voted Vice President and Allyson Shelby was voted Second Vice President.

For a full list of Board and Committee members, please visit the Town website.



Summer / Seasonal Job Openings



The Town of Newburgh is looking for seasonal help at two (2) locations:

- Lou Dennis Community Park (402 Park Drive)
- Leon Key Wastewater Treatment Facility (6366 Vanada Road)

Lou Dennis Community Park is in need of a Head Splash Pad Attendant and several Splash Pad Attendants. Head Splash Pad Attendant must be 18 years or older while the Splash Pad Attendants can be 15 years or older with a valid work permit.

The Wastewater Treatment Facility is looking for seasonal maintenance personal that will do miscellaneous tasks around the plant and various plant locations. Must be 18 years or older.

For a full job description, salary range or to apply—please email Andrea Balboni at abalboni@newburgh-in.gov or apply online at ziprecruiter.com

BUZZ IN THE BURGH

Buzz In The Burgh, is a community-wide texting program that allows local community organizations to easily communicate all the wonderful events, initiatives and happenings in Downtown Newburgh.



Simply text the word **NEWBURGH** to **55678** or scan the QR code to join. Text alerts will be sent to your phone regarding upcoming events and activities taking place downtown. The texts will often contain a clickable link that will direct you to a secure site with complete event details. Expect 1 to 4 texts on average per month and maybe a few more during the holiday months.

You will NEVER receive spam, solicitations, or junk. Your phone number will NEVER be sold or used for any other purpose and the highest privacy standards will be adhered to.

Participants are able to opt-out at any time by replying with the word STOP, or you can text HELP to receive assistance. Text and data rates may apply.

Newburgh Community Theater presents:



Showing
April 21st & 22nd
April 28th & 29th
at the
American Legion



Bell Road Library Used Book Sale May 18, 2023

LOCAL EVENTS

April 29, 2023 Arts Commission Plenaire

Allen Family Amphitheater

May 6, 2023 HNI Beer & Wine Festival Old Lock and Dam Park

> May 18, 2023 Wildcat Mile

May 25, 2023 Splash Pad Opens

May 28, 2023 HNI Strawberry Social Old Lock and Dam Park

June 2nd & 3rd, 2023 Community Wide Yard Sale

June 3, 2023
Farmers Market Begins
Landing Parking Lot
Every Saturday through August
8AM to 12PM

June 3, 2023Plum Street Vendor Market

June 9, 2023 Heavy Trash Pickup—East Side

June 10, 2023 Warrick County Pride Event Old Lock and Dam Park

June 23, 2023 Heavy Trash Pickup—West Side

July 1, 2023 Newburgh Neighbor Grant Music Festival

September 16, 2023 Sir Brit Car Show Old Lock and Dam Park

October 12-15, 2023 Halloween Illuminations Aurand Trailhead

October 13-15, 2023 Ghostly Hayrides

October 19-22, 2023 Halloween Illuminations Aurand Trailhead

November 25, 2023 Small Business Saturday Downtown Newburgh

Nov. 30-December 3, 2023 Newburgh Winterlights Aurand Trailhead

All Together Now

This summer the Newburgh Chandler Public Library will be promoting the "All Together Now" Summer Reading Program. As part of the program, the Downtown Newburgh branch will be hosting an "All Together Now" Day to promote awareness, kindness, friendship, and equality with the support of the Newburgh Diversity and Inclusion Committee.




Date: July 17, 2023 Time: 10A M—2PM Location: Newburgh Town Hall



Newburgh Museum Exhibits and Events







For more information on museum, event details, volunteer opportunities or to become a member of the Newburgh Museum, please visit their website at www.newburghmuseum.org or call 812-853-5045.

NEWBURGH TURNS 220

As a town situated on the fertile banks of the Ohio River, Newburgh has a long and rich history of human activity. Western explorers first discovered the area in the 17th centuries. But for centuries prior to that it had been inhabited by the Shawnee and was near the center of prehistoric Mississippian culture even as late as 1450 A.D. Evidence of this prehistoric society remains today at Angel Mounds, a National Historic Landmark, and Ellerbusch Site, both approximately two miles west of Newburgh.

The principal founders of Newburgh are John Sprinkle and Abner Luce. Sprinkle, a businessman of German descent, landed in Newburgh in the spring of 1803, thirteen years before Indiana entered the Union as the 19th state. He secured land grants in 1812 and in 1818 platted what became known as Sprinklesburgh. It was the first town in Warrick County. The original plat of Sprinklesburgh consisted of approximately 12 blocks immediately west of today's downtown Newburgh. In 1820, Sprinkle sold Samuel Short 82 of the 102 lots. Mr. Short began to call the town Mount Prospect.

Abner Luce founded Newburgh almost directly to the east of Sprinklesburgh in 1829. According to some historical sources Luce's plat was merged with Sprinkelsburgh in 1837, though the first reference of this in the General Assembly doesn't occur until 3 February 1841. At that time the name of the town was changed to Newburgh.

Early on in its history Newburgh enjoyed prosperity. By 1850, the town had grown to be regional riverport. Much of its growth in this time period was due to coal mining. The first underground mine shaft in Indiana was sunk in Newburgh in 1850. However, when the national railway system came to southern Indiana, it bypassed Newburgh completely in favor of Evansville, beginning a permanent shift in regional economic dominance.

On July 18, 1862, Newburgh was the first town north of the Mason-Dixon line to be captured by the Confederate forces during the American Civil War in what would come to be known as the Newburgh Raid. Colonel Adam "Stovepipe" Johnson, with a partisan band, crossed the Ohio River and confiscated supplies and ammunition without a shot being fired.

The Confederates would have been unable to shell the city (as promised) had Newburgh put up a fight. The Confederates' "cannons" were an assemblage of a stove pipe, a charred log, and wagon wheels. The raid convinced the federal government that it was necessary to supply Indiana with a permanent force of regular Union Army soldiers to counter future raids. Many of the structures used in this raid are still standing, including The Exchange Hotel.

Newburgh's economy benefited from the construction of the Lock and Dam 47 in the 1920s, and its replacement in 1974 with the Newburgh Lock and Dam. The town has also benefited from the arrival, and later expansions, of the Aluminum Company of America (ALCOA) in the 1950s and then the 1970s. Many of Newburgh's residents are commuters to businesses and industry in Evansville and surrounding areas.

Today Newburgh's Historic Preservation District on the Ohio River, with the scenic Rivertown Trail, provides residents and visitors with specialty shops, antique stores, and unique dining opportunities in a serene picturesque setting.

For a list of significant events in Newburgh, turn to page 14.




Plant a Legacy Tree 20 Years Later

During the Town of Newburgh's Bicentennial Celebration in 2003, the Town of Newburgh, along with the Department of Natural Resources and former State Representative Brian Hasler, passed out two hundred (200) trees for residents to plant. The trees were redbuds and bald cypress and in addition to a tree, residents were given a certificate. The trees and certificate were handed out on November 16, 2003.

The pictures to the right, show what the saplings would have looked like and what a 20 year old tree would look like now. If you have a Bicentennial Legacy Tree, the Town of Newburgh would love to see a picture of the tree and certificate (if you still have). You can send the photos to Andrea Balboni at abalboni@newburgh-in.gov and we will feature them in the fall newsletter, our Town Facebook page and website.





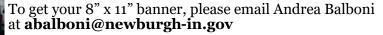




220th Anniversary Banners

In honor of the Town of Newburgh's 220th Anniversary, banners have been placed around Town.

You can get your own commemorative banner, measuring 8" x 11" with two grommets at the top, for \$7.00 each. A portion of the banner cost (\$0.85) will go into a restrictive fund for the Newburgh Neighbor Grant which is a matching grant program that assists property owners in restoring and rehabilitating homes within Newburgh Historic Districts.



Please provide name, contact information and how many

2022

banners you are requesting. A Bulk order will be placed for banners on April 28th with pickup approximately two (2) weeks from order date. Banners can be used in many ways (added to a wreath, yard flag, shadow box, etc.) We would love to see how you utilized the flag.

Please send a photo to Andrea Balboni at abalboni@newburgh-in.gov.



In 2053 the Town of Newburgh will...

In 30 years the Town of Newburgh will celebrate its 250th anniversary. We are asking elementary school students (K-5th) to either draw us a picture, write us an essay or both; on what they think the Town of Newburgh will be like in the year 2053.

Winners will be selected and will have the opportunity to meet Town leaders and staff to discuss their ideas over pizza.

Submissions must include name, grade and age, address and contact information.

You can drop off submissions at Town Hall (M-F 8AM-4PM), mail to Town of Newburgh P.O. Box 6, Newburgh, IN 47629 Attention: Year 2053 or email Andrea Balboni at abalboni@newburgh-in.gov.

Entries due by September 28, 2023

Donate Historical Items

If you feel you have items of historical significance to Newburgh or Warrick County and would like to donate them, you can contact the Newburgh Museum at 812-853-5045 or the Warrick County Museum at 812-897-3100.





New Rate

\$18.49 per month

This rate will appear on your Utility/Sewer Bill

Trash Bags

Trash bags left outside of the trash can will not be picked up. All trash must be within a Renewable Resources container



Z-VIII

Yard Waste

All yard waste must be placed within the Renewable Resources container



Extra Can

\$5.00 extra per month Added to utility/sewer bill Contact Town Hall at 812-853-1720 x 6 for an additional container or email abalboni@newburgh-in.gov

Missed Pickup

Contact Town Hall at 812-853-1720 x 6 to report a missed trash or recycle pickup



Curb Removal

Per Newburgh Code \$50.03, all trash and recycle containers shall be removed from the curb within 24 hours of being emptied

HOW TO DEAL WITH FALL LEAVES

Mulch the Leaves

Instead of raking the leaves, turn them into mulch. This will take less time and leaves make for excellent mulch. A spread of mulched leaves over a perennial bed provides insulation and improves soil quality as it decomposes. Like any mulch, you don't want to pile the leaves directly against shrub or tree trucks. Instead arrange them around stems like a donut, leaving some space around stems for airflow.

Compost the Leaves

Collect the leaves in a compost bin and let nature do the rest. The leaves will break down into soil that plants love.

Warrick County Solid Waste

Warrick County Solid Waste excepts leaves. For hours of operation please call 812-897-6210.

Add to Trash Container

Leaves can be picked up on your regular trash pickup day, but must be placed within the trash container. No bags outside of the container will be picked up.

If you have major concerns about the leaves on your property, please contact Newburgh Town Hall at 812-853-1720 x 6.

Special Paper Shredding Event

When: Friday

April 14, 2023

Where: Living Word

Christian Church,

3888 IN-261, Newburgh,

IN

Time:

10:00 A.M. to 1:00 P.M.

CELEBRATE EARTH DAY 2023



Household Hazardous Waste Collection

Saturday, April 22, 2023 8 a.m. to Noon Kaiser Aluminum Clubhouse

Enter at Kaiser Aluminum's Main Entrance at Intersection of IN-66 and SR-61 and follow posted signs.

No Electronics will be accepted.

Only 10 gallons of paint per vehicle. No commercial painters.

Hosted by:







See other side for types of waste that will be collected.

Open to all residents of Warrick County and employees of Alcoa and Kaiser Aluminum.

All items must be labeled and in closed containers. We reserve the right to limit quantities.



Explosives Microwaves
Dishwashers Telephones
Medical sharps/needles Pagers and Cell phones
Nitrous oxide Answering machines

WARRICK COUNTY RECYCLING AND RESOURCE MANAGEMENT DISTRICT
Phone: 812-897-6155 • Reduce, Re-use, Recycle! • WarrickRecycles.org

Find us on Facebook at Warrick County Recycling And Resource Management District

Trash and Recycle Pickup Times

Per the Town of Newburgh, Indiana Specifications for Solid Waste and Recycle Collection Service Contract, "The Contractor shall not commence the collection as provided for before 6:00 A.M., local time, and shall be completed by 6:00 P.M. local time, on any single day of collection."

Renewable Resources has one driver assigned to the three Newburgh routes. The driver starts at 6 A.M. picking up recycling in the recycling truck. After all recycling as been picked up, the truck is swapped out for the trash truck and trash containers are emptied.

If your recycle is not put out by 6 A.M. and is missed, they are not able to pick back up. The Town suggests all trash and recycle be put out the night before to ensure proper pickup.

COMMUNITY WIDE YARD SALE

June 2nd and 3rd

Please register by May 26th to be included on the yard sale list. You can register by calling Town Hall at 812-853-1720 ext: 0 (zero) or email Lynette Temple at ltemple@newburgh-in.gov.

A list of yard sales will be available on May 30th at Town Hall, on the Town Website and on the Town Facebook page.

HEAVY TRASH PICKUP

Fax machines

DVD/CD Players

Stereos and Radios TVs (Any size or type)

Modems

East Side of State Street—June 9th West Side of State Street—June 23rd

All heavy items must be set out on the scheduled collection day but no earlier than 24 hours before scheduled pickup.

Items NOT collected

- Tires
- Concrete/Bricks

Air conditioners or freon

Refrigerators

Ammunition

Infectious waste

- Dirt
- Automobile Parts
- Batteries
- Paint and Other Hazardous Liquids
- Any Item Longer than 8 Feet
- Yard Waste

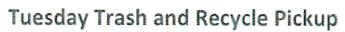
Types of Items Collected

- Indoor/Outdoor Furniture
- **Appliances** (refrigerators and freezers will be picked up but ONLY if the refrigerants have been removed and tagged by a professional
- Building Material/Construction Debris
 (must be in a container and weigh no more than 75 pounds—containers must be able to hold the weight even if wet)
- Carpeting (carpet must be rolled and bundled and cut into 4 foot lengths)





2023





		Ja	nua	ry		
S	M	T	W	т	F	s
1	2	3	4	5	6	7
8	9	10	11	12	13	14
15	16	17	18	19	20	21
22	23	24	25	26	27	28
29	30	31				

		Fe	bru	ary		
S	M	Т	w	T	F	5
			1	2	3	4
5	6	7	8	9	10	11
12	13	14	15	16	17	18
19	20	21	22	23	24	25
26	27	28				

		A	larc	h		
S	M	T	w	T	F	5
			1	2	3	4
5	6	7.	8	9	10	11
12	13	14	15	16	17	18
19	20	21	22	23	24	25
26	27	28	29	30	31	

Pater by Pater A 100 Perc Sand			Apri	1		
S	M	T	W	Т	F	S
						1
2	3	4	5	6	7	8
9	10	11	12	13	14	15
16	17	18	19	20	21	22
23	24	25	26	27	28	29
30						

	May									
S	M	T	W	T	F	S				
	1	2	3	4	5	6				
. 7	8	9	10	11	12	13				
14	15	16	17	18	19	20				
21	22	23	24	25	26	27				
28	29	30	31							

Product States			lune			
S	M	Т	W	T	F	s
				1	2	3
4	5	6	7	8	9	10
11	12	13	14	15	16	17
18	19	20	21	22	23	24
25	26	27	28	29	30	

	July									
S	M	T	W	T	F	5				
						1				
2	3	4	5	6	7	8				
9	10	11	12	13	14	15				
16	17	18	19	20	21	22				
23	24	25	26	27	28	29				
30	31									

August									
S	M	Т	W	Т	F	s			
		1	2	3	4	5			
6	7	8	9	10	11	12			
13	14	15	16	17	18	19			
20	21	22	23	24	25	26			
27	28	29	30	31					

		Sep	tem	ber		
S	M	T	W	Т	F	S
					1	2
3	4	5	6	7	8	9
10	11	12	13	14	15	16
17	18	19	20	21	22	23
24	25	26	27	28	29	30

October										
5	M	Т	W	Т	F	s				
1	2	3	4	5	6	7				
8	9	10	11	12	13	14				
15	16	17	18	19	20	21				
22	23	24	25	26	27	28				
29	30	31								

Table 1	November									
S	M	Т	w	T	F	5				
			1	2	3	4				
5	6	7	8	9	10	11				
12	13	14	15	16	17	18				
19	20	21	22	23	24	25				
26	27	28	29	30						

Page 1		Dec	em	ber		
5	M	Т	W	Т	F	5
					1	2
3	4	5	6	7	8	9
10	11	12	13	14	15	16
17	18	19	20	21	22	23
24	25	26	27	28	29	30
21						



2023

Wednesday Trash and Recycle Pickup



January									
5	M	Т	W	Т	F	5			
1	2	3	4	5	6	7			
8	9	10	11	12	13	14			
15	16	17	18	19	20	21			
22	23	24	25	26	27	28			
29	30	31							

	February									
5	M	Т	W	T	F	5				
			1	2	3	4				
5	6	7	8	9	10	11				
12	13	14	15	16	17	18				
19	20	21	22	23	24	25				
26	27	28								

March									
5	M	T	W	T	F	5			
			1	2	3	4			
5	6	7	8	9	10	11			
12	13	14	15	16	17	18			
19	20	21	22	23	24	25			
26	27	28	29	30	31				

	April									
5	M	T	W	Т	F	5				
						1				
2	3	4	5	6	7	8				
9	10	11	12	13	14	15				
16	17	18	19	20	21	22				
23	24	25	26	27	28	29				
30										

May									
5	М	Т	W	Т	F	5			
	1	2	3_	4	5	6			
7	8	9	10	11	12	13			
14	15	16	17	18	19	20			
21	22	23	24	25	26	27			
28	29	30	31						

		erente (lune			
5	М	Т	W	Т	F	5
				1	2	3
4	5	6	7	8	9	10
11	12	13	14	15	16	17
18	19	20	21	22	23	24
25	26	27	28	29	30	

July									
5	M	Т	W	Т	F	5			
						1			
2	3	4	5	6	7	8			
9	10	11	12	13	14	15			
16	17	18	19	20	21	22			
23	24	25	26	27	28	29			
30	31								

August									
5	M	T	W	Т	F	5			
		1	2	3	4	5			
6	7	8	9	10	11	12			
13	14	15	16	17	18	19			
20	21	22	23	24	25	26			
27	28	29	30	31					

	September									
5	M	Т	W	Т	F	5				
					1	2				
3	4	5	6	7	8	9				
10	11	12	13	14	15	16				
17	18	19	20	21	22	23				
24	25	26	27	28	29	30				

October									
S	M	T	W	Т	F	S			
1	2	3	4	5	6	7			
8	9	10	11	12	13	14			
15	16	17	18	19	20	21			
22	23	24	25	26	27	28			
29	30	31							

Carrier Karaya	November									
5	M	T	W	T	F	5				
			1	2	3	4				
5	6	7	8	9	10	11				
12	13	14	15	16	17	18				
19	20	21	22	23	24	25				
26	27	28	29	30						

		Dec	em	ber		
.5	M	Т	W	Т	F	5
					1	2
3	4	5	6	7	8	9
10	11	12	13	14	15	16
17	18	19	20	21	22	23
24	25	26	27	28	29	30
31		,				



2023

Thursday Trash and Recycle Pickup



January									
5	M	T	W	Т	F	5			
1	2	3	4	5	6	7			
8	9	10	11	12	13	14			
15	16	17	18	19	20	21			
22	23	24	25	26	27	28			
29	30	31							

	February									
5	M	Т	W	Т	F	5				
			1	2	3	4				
5	6	7	8	9	10	11				
12	13	14	15	16	17	18				
19	20	21	22	23	24	25				
26	27	28	,							

distribution of the second	ng dise	N	larc	h		
5	M	Т	w	Т	F	5
			1	2	3	4
5	6	7	8	9	10	11
12	13	14	15	16	17	18
19	20	21	22	23	24	25
26	27	28	29	30	31	

	April								
5	M	T	W	T	F	5			
						1			
2	3	4	5	6	7	8			
9	10	11	12	13	14	15			
16	17	18	19	20	21	22			
23	24	25	26	27	28	29			
30									

			May			
S	M	T	W	T	F	S
	1	2	3	4	5	6
7	8	9	10	11	12	13
14	15	16	17	18	19	20
21	22	23	24	25	26	27
28	29	30	31			

	June									
5	M	T	W	T	F	5				
				1	2	3				
4	5	6	7	8	9	10				
11	12	13	14	15	16	17				
18	19	20	21	22	23	24				
25	26	27	28	29	30					

July								
5	M	T	W	Т	F	S		
						1		
2			5		7	8		
9	10	11	12	13	14	15		
16	17	18	19	20	21	22		
23	24	25	26	27	28	29		
30	31							

		A	ugu	st		
5	M	Т	w	T	F	5
		1	2	3	4	5
6	7	8	9	10	11	12
13	14	1 5	16	17	18	19
20	21	22	23	24	25	26
27	28	29	30	31		

	Septem ber									
5	M	Т	W	Т	F	5				
					1	2				
3	4	5	6	7	8	9				
10	11	12	13	14	15	16				
17	18	19	20	21	22	23				
24	25	26	27	28	29	30				

October									
5	M	T	W	Т	F	S			
1	2	3	4	5	6	7			
8	9	10	11	12	13	14			
15	16	17	18	19	20	21			
22	23	24	25	26	27	28			
29	30	31							

November								
S	M	T	W	Т	F	5		
			1	2	3	4		
5	6	7	8	9	10	11		
12	13	14	15	16	17	18		
19	20	21	22	23	24	25		
26	27	28	29	30				

December									
5	M	Т	W	Т	F	5			
					1	2			
3	4	5	6	7	8	9			
10	11	12	13	14	15	16			
17	18	19	20	21	22	23			
24	25	26	27	28	29	30			
31									



LIST OF RECYCLABLES

WARRICK COUNTY CURBSIDE COLLECTION RECYCLING PROGRAM DETAILS

What can you RECYCLE?

Newspaper

Cardboard

Household Paper

(Examples: Office Copy Paper, Junk Mail, Magazines)

Plastic #1 & #2

(Examples: Water / Soda Bottles, Detergent Jugs, Milk Jugs)

Metal Cans

Aluminum Cans

PLEASE CLEAN ALL CONTAINERS BEFORE RECYCLING THEM

Things NOT to RECYCLE?

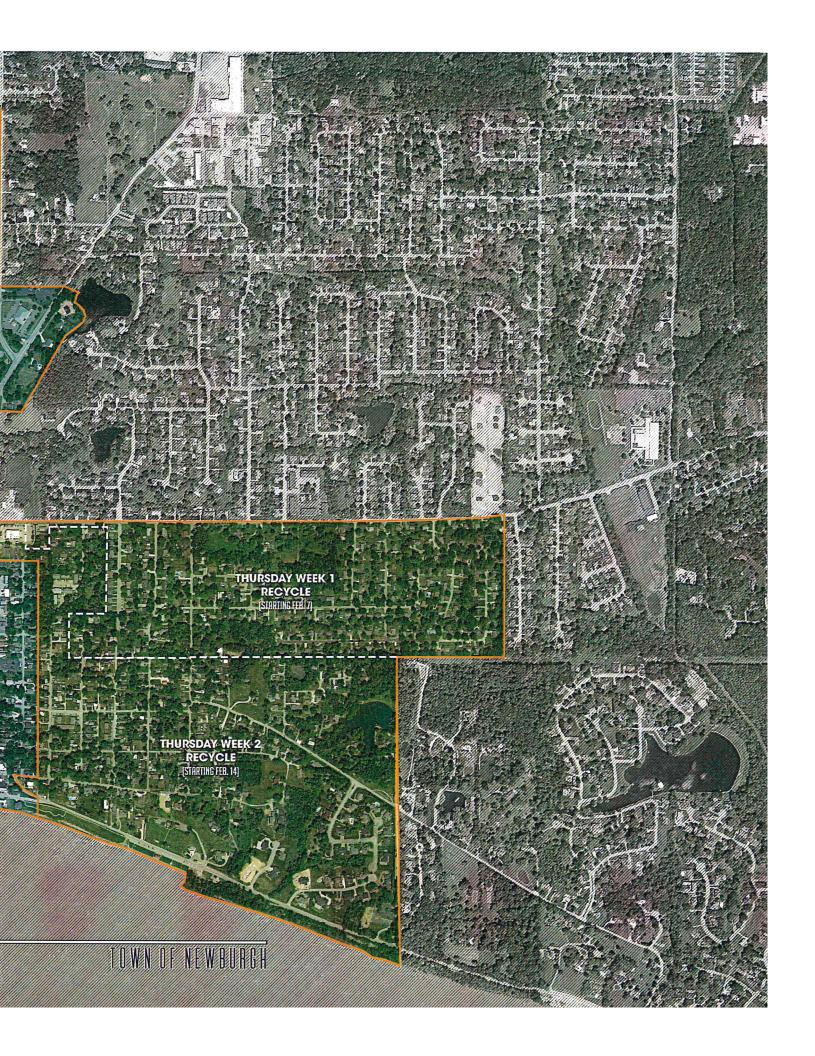
Kitty Litter, Diapers, Glass, Paint, Animal Carcus, Paper Towels/Napkins, Styrofoam, Phonebook/Catalogs, Hardback Books, Plastic Bags, Paper Plates, Electronics/TV's, Food of any type.



P.O. BOX 533 BOONVILLE, IN 47601 877.752.3024 INFO@RENEWABLE-RESOURCES.ORG







Timeline of Significant Events


 Newburgh area first settled by John Sprinkle 1807 John Sprinkle recorded purchase of 205 acres at location of present-day Newburgh and first steam-powered boat passed Newburgh on Ohio River 1818 Town of Newburgh platted consisting of 102 lots and ferry service across Ohio River was established by Jacob Keel 1821 Town of Newburgh platted consisting of 102 lots and ferry service across Ohio River was established by Jacob Keel 1832 Town of Newburgh platted adjacent to Sprinklesburgh by Abner Luce 1837 Town of Newburgh, Sprinklesburgh and a flation in shaped plot of ground between them were consolidated and named Newbourgh (the "o" was later dropped) 1842 Delaney Academy founded, becoming prominent educational center in southwest Indiana 1846 Myrtle Ridge Cemetery was established 1851 Construction or Cumberland Presbyterian Church begins 1852 Construction or Plank Road from Newburgh to Boonville is complete 1863 Newburgh raided by Confederate forces on July 18th, the first Confederate raid in Indianal 1867 1868 Newburgh School opened on Monroe Street 1870 First class graduated from Newburgh High School 1888 Evansville, Suburban and Newburgh (ES&N) Railway Company organized 1896 First class graduated from Newburgh High School 1896 Sex Railway Company discontinued service 1944 Town acquires 3 additional lots for Kiwanis Community Playground 1995 Town acquires 3 additional lots for Kiwanis Community Playground 1996 First class graduated from Newburgh High School 1996 First class graduated from Newburgh High School 1996 First class graduated from Newburgh High School 1997 Town acquires 3 additional lots for Kiwanis Community Playground 1998 First class graduated from Newburgh Playground (524 Filmore St) 1990 First open Engineers 2000 Rewburgh Riverfront Walkway dedicated 2002 Newburgh Police move to 527 State Street 2005 Tow				
at location of present-day Newburgh and first steam-powered boat passed Newburgh on Ohio River 1812 First overland mail route serving Newburgh established from Louisville 1818 Town of Sprinklesburgh platted consisting of 102 lots and ferry service across Ohio River was established by Jacob Keel 1832 Town of Newburgh platted adjacent to Sprinklesburgh by Abner Luce 1837 Town of Newburgh, Sprinklesburgh and a flat iron shaped plot of ground between them were consolidated and named Newbourgh (the "o" was later dropped) 1842 Delaney Academy founded, becoming prominent educational center in southwest Indiana 1846 Myrtle Ridge Cemetery was established Seel Construction of Plank Road from Newburgh to Boonville is complete 1852 Construction on Cumberland Presbyterian Church begins 1863 Newburgh acquires Old Lock and Dam Park and AMAX Athletic Fields 1876 Newburgh raided by Confederate forces on July 18th, the first Confederate raid in Indiana 1867 Delaney Academy moves to Illinois 1868 Newburgh School opened on Monroe Street 1860 First class graduated from Newburgh High School 1888 Evansville, Suburban and Newburgh (ES&N) Railway Company organized 1897 First public library in Warrick County established in Newburgh by U.S. Army Corps of Engineers 1898 Exhaption of Service Work of State Street (Donstruction of Plank Road from Newburgh) High School 1898 Evansville, Suburban and Newburgh (ES&N) Railway Company organized 1899 Exst & Railway Company discontinued service 1991 Town acquires 11 of 16 lots that eventually will make up Kiwanis Community Playground (524 Filmore St) 1995 Lot class graduated from Newburgh High School 1995 Late class graduated from Newburgh High School 1996 Let class graduated from Newburgh High School 1997 Town acquires the last 2 lots of Kiwanis Community Playground 1998 Let class graduated from Newburgh High School 1998 Let class graduated from Newburgh High School 1999 Late Class graduated from Newburgh High School 1990 Let class graduated from Newburgh High School 1991	1803	Newburgh area first settled by John Sprinkle	1965	Town of Newburgh purchased Cumberland
at location of present-day Newburgh and first steam-powered boat passed Newburgh on Ohio River 1812 First overland mail route serving Newburgh established from Louisville 1818 Town of Sprinklesburgh platted consisting of 102 lots and ferry service across Ohio River was established by Jacob Keel 1822 Town of Newburgh platted adjacent to Sprinklesburgh by Abner Luce 1837 Town of Newburgh, Sprinklesburgh and a flat iron shaped plot of ground between them were consolidated and named Newbourgh (the "o" was later dropped) 1842 Delaney Academy founded, becoming prominent educational center in southwest Indiana 1846 Myrtle Ridge Cemetery was established Seel Construction of Plank Road from Newburgh to was later dropped) 1842 Construction of Newburgh (the "o" was later dropped) 1844 Onnore) 1852 Construction of Newburgh (the "o" was later dropped) 1845 Delaney Academy founded, becoming prominent educational center in southwest Indiana 1846 Myrtle Ridge Cemetery was established Bear Construction on Cumberland Presbyterian Church begins 1852 Construction of Plank Road from Newburgh (the "o" was later dropped) 1849 Town of Newburgh adjures Old Lock and Dam Park and AMAX Athletic Fields 1851 Construction on Cumberland Presbyterian (Water Street block between State and Monroe) 1864 Myrtle Ridge Cemetery was established 1861 Construction on Cumberland Presbyterian Church begins 1865 Newburgh raded by Confederate forces on July 18th, the first Confederate forces on July 18th, the first Confederate raid in Indiana 1867 Delaney Academy moves to Illinois 1868 Newburgh School opened on Monroe Street 1880 First class graduated from Newburgh High School 1881 Evansville, Suburban and Newburgh (ES&N) 1882 Robins President Presbyterian Church begins 1883 Evansville, Suburban and Newburgh (ES&N) 1884 Robins Presbyterian Church Begins Presbyterian Church begins 1895 Newburgh School opened on Monroe Street 1896 Newburgh Treceived \$10,000 from Carnegie Foundation for construction of a new library 1896 Newburgh Sch	1807	John Sprinkle recorded purchase of 205 acres		Presbyterian Church for use as Town Hall
steam-powered boat passed Newburgh on Ohio River 1812 First overland mail route serving Newburgh established from Louisville 1818 Town of Sprinklesburgh platted consisting of 102 lots and ferry service across Ohio River was established by Jacob Keel 1821 Town of Newburgh platted adjacent to Sprinklesburgh by Abner Luce 1822 Town of Newburgh platted adjacent to Sprinklesburgh by Abner Luce 1837 Town of Newburgh, Sprinklesburgh and a flat iron shaped plot of ground between them were consolidated and named Newbourgh (the "o" was later dropped) 1842 Delaney Academy founded, becoming prominent educational center in southwest Indiana 1846 Myrtle Ridge Cemetery was established 1851 Construction on Cumberland Presbyterian Church begins 1852 Construction on Clumberland Presbyterian Church begins 1862 Newburgh school opened on Monroe Street Pirst class graduated from Newburgh High School 1888 Evansville, Suburban and Newburgh (ES&N) Railway Company organized 1897 First pointed in Newburgh by U.S. Army Corps of Engineers 1908 Newburgh Freeded by Confederate raid in Indiana Pelaney Academy moves to Illinois 1898 Newburgh School opened on Monroe Street Pirst class graduated from Newburgh High School 1899 Exams law y Company discontinued service 1901 Town acquires 11 of 6 lots that eventually will make up Kiwanis Community Playground 1905 Ext slaws graduated from Newburgh High School 1906 Event was a stablished from Newburgh High School 1906 Event was a stablished from Newburgh High School 1907 Town acquires the last 2 lots of Kiwanis Community Playground 1908 Letter of Historic Places Historic Newburgh Police move to \$27 State Street Newburgh Right School 1908 Newburgh Newborgh Police move to \$27 State Street Newburgh Senior Center opens on Jefferson Street Street Street Newburgh Right School 1908 Newburgh School Opened on Monroe Street Newburgh Right School 1909 Newburgh Rochool Opened on Monroe Street Newburgh Newburgh Rochool Opened Newburgh Rochool Opened Opened Opened Opened Opened Opened Opened		at location of present-day Newburgh and first	1972	Newburgh Community Pool Opens
Ohio River 1812 First overland mail route serving Newburgh established from Louisville 1818 Town of Sprinklesburgh platted consisting of 102 lots and ferry service across Ohio River was established by Jacob Keel 1832 Town of Newburgh platted adjacent to Sprinklesburgh plated adjacent to Sprinklesburgh plated adjacent to Sprinklesburgh by Abner Luce 1837 Town of Newburgh, Sprinklesburgh and a flat iron shaped plot of ground between them were consolidated and named Newbourgh (the "o" was later dropped) 1842 Delaney Academy founded, becoming prominent educational center in southwest Indiana 1846 Myrtle Ridge Cemetery was established 1851 Construction on Cumberland Presbyterian Church begins 1852 Construction of Plank Road from Newburgh to Boonville is complete 1862 Newburgh raided by Confederate forces on July 18th, the first Confederate raid in Indiana 1867 Delaney Academy moves to Illinois 1868 Newburgh raided by Confederate forces on July 18th, the first Confederate raid in Indiana 1867 Delaney Academy moves to Illinois 1868 Newburgh Robool opened on Monroe Street 1880 First class graduated from Newburgh High School 1888 Evansville, Suburban and Newburgh (ES&N) Railway Company organized 1897 First public library in Warrick County established in Newburgh 1916 Newburgh Town Hall (200 State Street) placed on National Register of Historic Places 1938 Highway 65c abandoned by state, renamed French Island Trail, Newburgh established a Historic Preservation District and the Fortress of Fun was built town School Street Newburgh Newburgh Newburgh School State Street) 1940 Newburgh School Organized 1950 Newburgh School Organized 1951 Newburgh School Newburgh High School 1952 Newburgh School Organized 1953 Newburgh School State Street) 1954 Newburgh School Organized 1955 Newburgh School Organized 1956 Newburgh School Organized School Newburgh High School 1956 Newburgh School Organized School Newburgh High School		_ , , , , , , , , , , , , , , , , , , ,		· · · · · · · · · · · · · · · · · · ·
1812First overland mail route serving Newburgh established from Louisville1975Construction completed on 2660 foot-long Newburgh Locks and Dam by U. S. Army1818Town of Sprinklesburgh platted consisting of 102 lots and ferry service across Ohio River was established by Jacob Keel1976Newburgh fire occurred at the Riverview Inn (Water Street block between State and Monroe)1837Town of Newburgh, Sprinklesburgh and a flat iron shaped plot of ground between them were consolidated and named Newbourgh (the "o" was later dropped)1978Newburgh Town Hall (200 State Street) placed on National Register of Historic Places1842Delaney Academy founded, becoming prominent educational center in southwest Indiana1980198019801854Myrtle Ridge Cemetery was established Construction on Cumberland Presbyterian Church begins1980198019801980198019801867Construction of Plank Road from Newburgh to Boonville is complete1993118toric inwildings burned in downtown area (SE corner State and Water Street)1867Newburgh raided by Confederate forces on July 18th, the first class graduated from Newburgh High School19981999199919991990			<i>,</i> , •	
established from Louisville Town of Sprinklesburgh platted consisting of 102 lots and ferry service across Ohio River was established by Jacob Keel Town of Newburgh platted adjacent to Sprinklesburgh by Abner Luce 1837 Town of Newburgh, Sprinklesburgh and a flat iron shaped plot of ground between them were consolidated and named Newbourgh (the "o" was later dropped) Delaney Academy founded, becoming prominent educational center in southwest Indiana Myrtle Ridge Cemetery was established Onstruction of Plank Road from Newburgh to Boonville is complete Newburgh raided by Confederate forces on July 18th, the first Confederate raid in Indiana 1867 Delaney Academy moves to Illinois Newburgh School opened on Monroe Street 1880 First class graduated from Newburgh High School Pirst public library in Warrick County established in Newburgh 1916 Newburgh received \$10,000 from Carnegie Foundation for construction of a new library 1928 U.S. Lock #47 built at Newburgh by U.S. Army Corps of Engineers 1930 Town acquires 10 f16 lots that eventually will make up Kiwanis Community Playground 1951 Town acquires 3 additional lots for Kiwanis Community Playground 1951 Town acquires 3 additional lots for Kiwanis Community Playground 1951 Leave May Company Organized 1964 Town acquires 10 f16 lots that eventually will 1975 Town acquires 3 additional lots for Kiwanis Community Playground 1965 Town acquires 11 lots of Kiwanis Community Playground 1965 Town acquires 3 additional lots for Kiwanis Community Playground 1965 Town acquires 3 additional lots for Kiwanis Community Playground 1965 Town acquires 3 additional lots for Kiwanis Community Playground 1965 Town acquires 3 additional lots for Kiwanis Community Playground 1976 Town acquires 4 face Cemtery was established 1976 Town acquires 4 face Cemtery was established and the five or was a preservation Hall and Veterans Monument is dedicated 1976 Town acquires 4 face Cemter 4 face face force and Matro 7 face face from Newburgh files on National Register of Historic Places 1977 Town lots	1812		1975	
Corps of Engineers 1932 Town of Newburgh platted adjacent to Sprinklesburgh by Abner Luce 1837 Town of Newburgh platted adjacent to Sprinklesburgh by Abner Luce 1837 Town of Newburgh platted adjacent to Sprinklesburgh by Abner Luce 1838 Town of Newburgh platted adjacent to Sprinklesburgh by Abner Luce 1848 Town of Newburgh platted adjacent to Sprinklesburgh by Abner Luce 1850 Town of Newburgh Sprinklesburgh and a flat iron shaped plot of ground between them were consolidated and named Newbourgh (the "o" was later dropped) 1842 Delaney Academy founded, becoming prominent educational center in southwest Indiana 1846 Myrtle Ridge Cemetery was established Construction on Cumberland Presbyterian Church begins 1851 Construction of Plank Road from Newburgh to Boonville is complete 1862 Newburgh raided by Confederate forces on July 18th, the first Confederate forces on July 18th, the first Confederate forces on July 18th, the first Confederate raid in Indiana 1867 Delaney Academy moves to Illinois 1868 Newburgh School opened on Monroe Street 1880 Evansville, Suburban and Newburgh High School 1881 Evansville, Suburban and Newburgh (ES&N) Railway Company organized 1892 Lock #47 built at Newburgh by U.S. Army Corps of Engineers 1933 Pown acquires 11 of 16 lots that eventually will make up Kiwanis Community Playground 1943 Newburgh Riverfront Walkway dedicated 2045 Newburgh Riverfront Walkway dedicated 2040 Newburgh Servert on District and the 2040 Newburgh Servert on Center opens on Jefferson 2040 Newburgh Riverfront Walkway dedicated 2040 Newburgh Servert on Center opens on Jefferson 2040 Newburgh S	-0		-7/0	-
1832 Town of Newburgh platted adjacent to Sprinklesburgh by Abner Luce 1837 Town of Newburgh, Sprinklesburgh and a flat iron shaped plot of ground between them were consolidated and named Newbourgh (the "o" was later dropped) 1842 Delaney Academy founded, becoming prominent educational center in southwest Indiana 1846 Myrtle Ridge Cemetery was established Construction on Cumberland Presbyterian Church begins 1851 Construction of Plank Road from Newburgh to Boonville is complete 1862 Newburgh raided by Confederate raid in Indiana 1866 Newburgh Rohool opened on Monroe Street Pirst class graduated from Newburgh High School 1888 Evansville, Suburban and Newburgh (ES&N) Railway Company organized 1890 ES&N Railway Company discontinued service Town acquires 11 of 16 lots that eventually will make up Kiwanis Community Playground 1960 Evans during a did town of the Community Playground 1961 Town acquires 3 additional lots for Kiwanis Community Playground 1962 Evans during 1 of 16 lots that eventually will School 1971 Town acquires 3 additional lots for Kiwanis Community Playground 1982 Evans during 1 of 16 lots that eventually will Robert of the Community Playground 1983 Chool 1984 Pirst class graduated from Newburgh High School 1985 Community Playground 1985 Chool 1986 Pirst class graduated from Newburgh High School 1986 Pirst class graduated from Newburgh High School 1987 Pirst public library in Warrick County established in Newburgh Police move to 527 State Street 1986 Pirst class graduated from Newburgh Police move to 23 West Jennings Street, 2000 State Street becomes a rental facility known as Preservation Hall and Veterans Monument is dedicated Rivertown Trail Phase I is completed Rivertown Trail Phase I is completed 2011 Community Splash Pad Opens 2015 Preservation Plass Pad Opens 2016 Preservation Plass Pad Open	1818			•
was established by Jacob Keel Town of Newburgh platted adjacent to Sprinklesburgh by Ahner Luce 1837 Town of Newburgh, Sprinklesburgh and a flat iron shaped plot of ground between them were consolidated and named Newbourgh (the "o" was later dropped) 1842 Delaney Academy founded, becoming prominent educational center in southwest Indiana 1846 Myrtle Ridge Cemetery was established 1851 Construction on Cumberland Presbyterian Church begins 1852 Construction of Plank Road from Newburgh to Boonville is complete 1862 Newburgh raided by Confederate forces on July 18th, the first Confederate raid in Indiana 1866 Newburgh School 1888 Evansville, Suburban and Newburgh (ES&N) Railway Company organized 1897 Newburgh received \$10,000 from Carnegie Foundation for construction of a new library established in Newburgh 1928 U.S. Lock #47 built at Newburgh by U.S. Army Corps of Engineers 1930 ES&N Railway Company discontinued service 1944 Town acquires 11 of 16 lots that eventually will make up Kiwanis Community Playground 1957 Town acquires 3 additional lots for Kiwanis Community Playground 1950 Last class graduated from Newburgh High School 1960 Eite dages graduated from Newburgh High School 1961 Revenued from Centle High School 1962 Ete dages graduated from Newburgh High School 1962 Ete dages graduated from Newburgh High School 1963 Part degree graduated from Newburgh High School 1964 Part degree graduated from Newburgh High School 1965 Part degree graduated from Newburgh High School 1966 Part degree graduated from Newburgh High School 1978 Newburgh Town Hall (200 State Street) 1980 Newburgh Town Hall (200 State Street) 1980 Dam Park and AMAX Athletic Fieldes 1980 Downtown Newburgh Iighs Downtown Newburgh Iighsor of Flastoric Places 1981 Historic Divisional Proportion of Newburgh Highsor of Historic Places 1984 Highway 662 abandoned by state, renamed 1985 First class graduated from Newburgh High School 1986 Newburgh School Opened on Monroe Street 1997 Newburgh School Opened on Monroe Street 1998 Newburgh School Opened on Mon	1010		1076	•
1832 Town of Newburgh platted adjacent to Sprinklesburgh by Abner Luce 1837 Town of Newburgh, Sprinklesburgh and a flat iron shaped plot of ground between them were consolidated and named Newbourgh (the "o" was later dropped) 1842 Delaney Academy founded, becoming prominent educational center in southwest Indiana 1846 Myrtle Ridge Cemetery was established 1851 Construction on Cumberland Presbyterian Church begins 1852 Construction of Plank Road from Newburgh to Boonville is complete 1862 Newburgh school opened on Monroe Street 1870 Delaney Academy moves to Illinois 1870 Delaney Academy moves to Illinois 1871 School 1872 First class graduated from Newburgh High School 1873 Sex Railway Company organized 1874 Town acquires 11 of 16 lots that eventually will 1875 Town acquires 3 additional lots for Kiwanis Community Playground 1875 Town acquires 3 additional lots for Kiwanis Community Playground 1876 Town acquires 13 additional lots for Kiwanis Community Playground 1876 Town acquires 4 last 2 lots of Kiwanis Community Playground 1877 Town acquires the last 2 lots of Kiwanis Community Playground 1878 Newburgh Town Hall (200 State Street) 1878 Newburgh Town Hall (200 State Street) 1878 Newburgh Achad AMAX Athletic Fields 1876 Historic Puses 1870 Downtown Newburgh listed on National Register of Historic Places 1870 Downtown Newburgh listed on National Register of Historic Places 1870 Downtown Newburgh listed on National Register of Historic Places 1870 Downtown Newburgh listed on National Register of Historic Places 1877 Newburgh Becomes a Sister Community with Newburgh, Burscough, Lancashire, United Kingdom 1870 Highway 662 abandoned by state, renamed Fortress of Fun was built 1871 Fortress of Fun was built 1872 Veterans Monument land is purchased by the Town 1873 Newburgh Folice move to 527 State Street 1874 Newburgh Folice move to 527 State Street 1875 Newburgh Folice move to 527 State Street 1875 Newburgh Senior Center opens on Jefferson 1876 Newburgh Senior Center opens on Jefferson 1876 Newburgh Riverfront Walk		•	19/0	0
1837 Town of Newburgh, Sprinklesburgh and a flat iron shaped plot of ground between them were consolidated and named Newbourgh (the "o" was later dropped) Delaney Academy founded, becoming prominent educational center in southwest Indiana Downtown Newburgh, Inc. established 1846 Myrtle Ridge Cemetery was established 1851 Construction on Cumberland Presbyterian Church begins Construction of Plank Road from Newburgh to Boonville is complete Newburgh raided by Confederate forces on July 18th, the first Confederate raid in Indiana 1967 Pelaney Academy moves to Illinois Newburgh School opened on Monroe Street 1880 First class graduated from Newburgh High School Sexnsville, Suburban and Newburgh (ES&N) Railway Company organized Sexnsville, Suburban and Newburgh Sexnool Se	1900	· · · · · · · · · · · · · · · · · · ·		
Town of Newburgh, Sprinklesburgh and a flat iron shaped plot of ground between them were consolidated and named Newburgh (the "o" was later dropped) 1842 Delaney Academy founded, becoming prominent educational center in southwest Indiana 1846 Myrtle Ridge Cemetery was established 1851 Construction on Cumberland Presbyterian Church begins 1862 Construction of Plank Road from Newburgh to Boonville is complete 1862 Newburgh raided by Confederate forces on July 18th, the first Confederate raid in Indiana 1866 Delaney Academy moves to Illinois 1868 Newburgh School opened on Monroe Street 1880 First class graduated from Newburgh High School 1881 Evansville, Suburban and Newburgh (ES&N) Railway Company organized 1897 First public library in Warrick County established in Newburgh 1998 Newburgh received \$10,000 from Carnegie Foundation for construction of a new library U.S. Lock #47 built at Newburgh by U.S. Army Corps of Engineers 1998 ES&N Railway Company discontinued service 1994 Town acquires 11 of 16 lots that eventually will make up Kiwanis Community Playground 1995 Last class graduated from Newburgh High School 1996 Last class graduated from Newburgh High School 1997 Town acquires the last 2 lots of Kiwanis Community Playground 1998 Chool 2001 National Register of Historic Places Town Newburgh is ded on National Register of Historic Places Town Newburgh, Imc. established Historic Newburgh Inc. established 1980 Dam Park and MAX Athelic Fields Historic Newburgh, Inc. established 1981 Historic Newburgh, Imc. established 1981 Historic Newburgh, Imc. established 1982 Historic buildings burned in downtown area (SE corner State and Water Street) Newburgh, Burscough, Lancashire, United Kingdom 1998 Highway 662 abandoned by state, renamed French Island Trail, Newburgh established a Historic Places 1999 Highway 662 abandoned by state, renamed French Island Trail, Newburgh established a Historic Places 1999 Newburgh Folice move to 527 State Street 2004 Newburgh Senior Center open on Jefferson St	1032	~	10=0	•
iron shaped plot of ground between them were consolidated and named Newbourgh (the "o" was later dropped) 1842 Delaney Academy founded, becoming prominent educational center in southwest Indiana 1846 Myrtle Ridge Cemetery was established 1851 Construction on Cumberland Presbyterian Church begins 1852 Construction of Plank Road from Newburgh to Boonville is complete 1862 Construction of Plank Road from Newburgh to Boonville is complete 1863 Newburgh raided by Confederate forces on July 18th, the first Confederate raid in Indiana 1866 Newburgh, Birst Confederate forces on July 18th, the first Confederate raid in Indiana 1867 Delaney Academy moves to Illinois 1868 Newburgh School opened on Monroe Street 1880 First class graduated from Newburgh High School 1888 Evansville, Suburban and Newburgh (ES&N) Railway Company organized 1897 First public library in Warrick County established in Newburgh 1908 U.S. Lock #47 built at Newburgh by U.S. Army Corps of Engineers 1909 ES&N Railway Company discontinued service 1904 Town acquires 11 of 16 lots that eventually will make up Kiwanis Community Playground 1905 ES&N Railway Company discontinued service 1904 Town acquires 3 additional lots for Kiwanis Community Playground 1905 Last class graduated from Newburgh High School 1906 Eirst eleas graduated from Newburgh High School 1908 Reversition Hall Roceveties Pilms Completed 2009 Reversition Hall Roceveties Pilms Completed 2001 Newburgh Requires Old Lock and Dam Park and AMAX Athletic Fields Historic Distorical Mistoric Distorical Mistoric Distorical Mistoric Distorical May Compensed SE construction of Cumberland Presbyterian (SE corner State and Water Street) 1908 Weburgh Buscough, Lancashire, United Kingdom 1908 Highway 662 abandoned by state, renamed French Island Trail, Newburgh stablished a Historic Preservation District and the Fortress of Fun was built 1909 Veterans Monument land is purchased by the Town 2001 Newburgh Riverfront Walkway dedicated Newburgh Senior Center Opens on Jefferson Street 2005 Town leases Overloo	400=		1978	_
consolidated and named Newbourgh (the "o" was later dropped) New Jeaney Academy founded, becoming prominent educational center in southwest Indiana Nyrtle Ridge Cemetery was established Construction on Cumberland Presbyterian Church begins Construction of Plank Road from Newburgh to Boonville is complete Newburgh raided by Confederate forces on July 18th, the first Confederate raid in Indiana Register of Historic Places Historic buildings burned in downtown area (SE corner State and Water Street) Newburgh Burscough, Lancashire, United Kingdom 1994 Newburgh Burscough, Lancashire, United Kingdom 1998 Highway 662 abandoned by state, renamed French Island Trail, Newburgh established a Historic Preservation District and the Fortress of Fun was built portion of Newburgh (ES&N) Railway Company organized 1886 Evansville, Suburban and Newburgh (ES&N) Railway Company organized 1897 First public library in Warrick County established in Newburgh Wester Stablished in Newburgh William Register of Historic Places 1993 Historic buildings burned in downtown area (SE corner State and Water Street) 1994 Newburgh becomes a Sister Community with Newburgh, Burscough, Lancashire, United Kingdom 1998 Highway 662 abandoned by state, renamed French Island Trail, Newburgh established a Historic Preservation District and the Fortress of Fun was built portress of Fun was built or Newburgh Riverfront Walkway dedicated 2001 Newburgh Riverfront Walkway dedicated 2002 Newburgh Roiner Newburgh High Selvent Trail Plase II is completed and Veterans Monument is dedicated 2004 Filmore St) Town acquires 11 of 16 lots that eventually will make up Kiwanis Community Playground 2005 Fown Hall moves to 23 West Jennings Street, 200 State Street becomes a rental facility known as Preservation Hall and Veterans Monument is dedicated 2016 Filmore St) 2018 Filmore St) Filmore St) Filmore St) Fown acquires 11 of 16 lots that eventually will make up Kiwanis Community Playground 2020 Filmore St) Filmore St) Filmore St) Filmore St) Filmore St)	1837			
was later dropped) Delaney Academy founded, becoming prominent educational center in southwest Indiana 1846 Myrtle Ridge Cemetery was established 1851 Construction on Cumberland Presbyterian Church begins 1852 Construction of Plank Road from Newburgh to Boonville is complete 1862 Newburgh raided by Confederate forces on July 18th, the first Confederate raid in Indiana 1867 Delaney Academy moves to Illinois 1868 Newburgh School opened on Monroe Street 1880 First class graduated from Newburgh High School 1881 Evansville, Suburban and Newburgh (ES&N) Railway Company organized 1893 Es&N Railway Company organized 1894 Newburgh Riverfront Walkway dedicated 2002 Newburgh Riverfront Walkway dedicated 2004 Newburgh Riverfront Walkway dedicated 2005 Newburgh Senior Center opens on Jefferson Street 2005 Town leases Overlook Park from Army Corps of Engineers 1930 Es&N Railway Company discontinued service 1944 Town acquires 11 of 16 lots that eventually will make up Kiwanis Community Playground 2008 Rivertown Trail Phase I is completed and Veterans Monument is dedicated 2016 Rivertown Trail Phase I is completed 2018 Newburgh Community Ploy Community Playground 2018 Newburgh Community Playground 2019 Last class graduated from Newburgh High School 2019 Last class graduated from Newburgh High School			1979	
1842 Delaney Academy founded, becoming prominent educational center in southwest Indiana 1846 Myrtle Ridge Cemetery was established 1851 Construction on Cumberland Presbyterian Church begins 1852 Construction of Plank Road from Newburgh to Boonville is complete 1862 Newburgh raided by Confederate forces on July 18th, the first Confederate raid in Indiana 1867 Delaney Academy moves to Illinois 1868 Newburgh School opened on Monroe Street 1880 First class graduated from Newburgh High School 1881 Evansville, Suburban and Newburgh (ES&N) Railway Company organized 1897 First public library in Warrick County established in Newburgh by U.S. Army Corps of Engineers 1908 U.S. Lock #47 built at Newburgh by U.S. Army Corps of Engineers 1909 U.S. Lock #47 built at Newburgh by U.S. Army Corps of Engineers 1900 ES&N Railway Company discontinued service 1914 Town acquires 11 of 16 lots that eventually will make up Kiwanis Community Playground 1957 Town acquires 3 additional lots for Kiwanis Community Playground 1959 Last class graduated from Newburgh High School 1960 Eiste aloes graduated from Newburgh High School 1970 Indiana 1981 Downtown Newburgh Historic blistoric buildings burned in downtown area (SE corner State and Water Street) 1994 Newburgh becomes a Sister Community with Newburgh Bigh sectores on July 18th, the first Confederate raid in Indiana Highway 662 abandoned by state, renamed French Island Trail, Newburgh established a Historic District and the Fortress of Fun was built 1999 Veterans Monument land is purchased by the Town 1998 Newburgh Riverfront Walkway dedicated 1900 Newburgh Riverfront Walkway dedicated 1900 Newburgh Riverfront Walkway dedicated 1900 Newburgh Police move to 527 State Street 1900 Newburgh School Power of Engineers 1900 State Street becomes a rental facility known as Preservation Hall and Veterans Monument is dedicated 1901 Rivertown Trail Phase II is completed 1902 State Street becomes a rental facility Rivertown Trail Phase II is completed 1903 Expansion of Newburgh High School 1904 Newbu		_	_	
prominent educational center in southwest Indiana 1846 Myrtle Ridge Cemetery was established 1851 Construction on Cumberland Presbyterian Church begins 1852 Construction of Plank Road from Newburgh to Boonville is complete 1862 Newburgh raided by Confederate forces on July 18th, the first Confederate raid in Indiana 1867 Delaney Academy moves to Illinois 1868 Newburgh School opened on Monroe Street 1880 First class graduated from Newburgh High School 1888 Evansville, Suburban and Newburgh (ES&N) Railway Company organized 1897 First public library in Warrick County established in Newburgh 1998 Newburgh received \$10,000 from Carnegie Foundation for construction of a new library Corps of Engineers 1994 Newburgh Riverfront Walkway dedicated 2002 Newburgh Police move to 527 State Street 2004 Newburgh Senior Center opens on Jefferson Street 2005 Town Hall moves to 23 West Jennings Street, 200 State Street becomes a rental facility known as Preservation District and the Fortress of Fun was built 1999 Veterans Monument land is purchased by the Town 2001 Newburgh Police move to 527 State Street 2004 Newburgh Senior Center opens on Jefferson Street 2005 Town Hall moves to 23 West Jennings Street, 200 State Street becomes a rental facility known as Preservation Hall and Veterans Monument is dedicated 2018 Rivertown Trail Phase II is completed Expansion of Newburgh Historic Districts 2019 Last class graduated from Newburgh High School 2020 Expansion of Newburgh Historic Districts 2020 Rivertown Trail Phase II is completed 2021 Expansion of Newburgh Historic Districts 2022 Newburgh Riverton Trail Phase II is completed 2023 Rivertown Trail Phase II is completed 2024 Expansion of Newburgh Historic Districts 2026 Rivertown Trail Phase II is completed 2027 Expansion of Newburgh Historic Districts 2028 Rivertown Trail Phase II is completed 2029 Rivertown Trail Phase II is completed 2020 Rivertown Trail Phase II is completed 2020 Rivertown Trail Phase II is completed 2020 Rivertown Trail Phase II	_		-	
Indiana 1846 Myrtle Ridge Cemetery was established 1851 Construction on Cumberland Presbyterian Church begins 1852 Construction of Plank Road from Newburgh to Boonville is complete 1862 Newburgh raided by Confederate forces on July 18th, the first Confederate raid in Indiana 1867 Delaney Academy moves to Illinois 1868 Newburgh School opened on Monroe Street 1880 First class graduated from Newburgh High School 1888 Evansville, Suburban and Newburgh (ES&N) Railway Company organized 1897 First public library in Warrick County established in Newburgh 1916 Newburgh received \$10,000 from Carnegie Foundation for construction of a new library 1928 U.S. Lock #47 built at Newburgh by U.S. Army Corps of Engineers 1930 ES&N Railway Company discontinued service 1944 Town acquires 11 of 16 lots that eventually will make up Kiwanis Community Playground 1957 Town acquires 3 additional lots for Kiwanis Community Playground 1959 Last class graduated from Newburgh High School 1960 Everans graduated from Newburgh High School 1960 Everans graduated from Newburgh High School 1970 Historic buildings burned in downtown area (SE corner State and Water Street) Newburgh, Burscough, Lancashire, United Kingdom 1988 Highway 662 abandoned by state, renamed French Island Trail, Newburgh established a Historic buildings burned in downtown area (SE corner State and Water Street) Newburgh, Burscough, Lancashire, United Kingdom 1989 Highway 662 abandoned by state, renamed French Island Trail, Newburgh established a Historic Potacomes a Sister Community with Newburgh, Burscough, Lancashire, United Kingdom 1989 Highway 662 abandoned by state, renamed French Island Trail, Newburgh Evervation District and the Fortress of Fun was built 1999 Veterans Monument land is purchased by the Town 1990 Newburgh Police move to 527 State Street 1900 Newburgh Police move to 527 State Street 1901 Newburgh Senior Center opens on Jefferson Street 2002 State Street becomes a rental facility known as Preservation Hall and Veterans Monument is dedicated Rivertown Trail	1842	•	1981	
1846 Myrtle Ridge Cemetery was established 1851 Construction on Cumberland Presbyterian Church begins 1852 Construction of Plank Road from Newburgh to Boonville is complete 1862 Newburgh raided by Confederate forces on July 18th, the first Confederate raid in Indiana 1867 Delaney Academy moves to Illinois 1868 Newburgh School opened on Monroe Street 1880 First class graduated from Newburgh High School 1881 Sevansville, Suburban and Newburgh (ES&N) Railway Company organized 1897 First public library in Warrick County established in Newburgh 1916 Newburgh received \$10,000 from Carnegie Foundation for construction of a new library 1928 U.S. Lock #47 built at Newburgh by U.S. Army Corps of Engineers 1930 ES&N Railway Company discontinued service 1944 Town acquires 11 of 16 lots that eventually will make up Kiwanis Community Playground 1957 Town acquires 3 additional lots for Kiwanis Community Playground 1959 Last class graduated from Newburgh High School 1959 Last class graduated from Newburgh High School 1960 First class graduated from Newburgh High School 1980 Highway 662 abandoned by state, renamed French Island Trail, Newburgh established a Historic Preservation District and the Fortress of Fun was built 1999 Veterans Monument land is purchased by the Town 1998 Highway 662 abandoned by state, renamed French Island Trail, Newburgh established a Historic Preservation District and the Fortress of Fun was built 1999 Veterans Monument land is purchased by the Town 1999 Newburgh Riverfront Walkway dedicated 1900 Newburgh Senior Center opens on Jefferson Street 2001 Newburgh Senior Center opens on Jefferson Street 2003 State Street becomes a rental facility known as Preservation Hall and Veterans Monument is dedicated 2008 Rivertown Trail Phase II is completed 2009 Expansion of Newburgh Historic Districts Newburgh Community Player Orden Lase 2009 Rivertown Trail Phase II is completed 2009 Rivertown Trail Phase III is completed 2009 Rivertown Trail Phase II is completed 2009 Rivertown Trail Phase II is completed 2009 R		-		e
1851 Construction on Cumberland Presbyterian Church begins 1852 Construction of Plank Road from Newburgh to Boonville is complete 1862 Newburgh raided by Confederate forces on July 18th, the first Confederate raid in Indiana 1867 Delaney Academy moves to Illinois 1868 Newburgh School opened on Monroe Street 1880 First class graduated from Newburgh High School 1881 Evansville, Suburban and Newburgh (ES&N) Railway Company organized 1897 First public library in Warrick County established in Newburgh 1998 Newburgh Riverfront Walkway dedicated 1899 Newburgh Riverfront Walkway dedicated 1890 Newburgh Police move to 527 State Street 1891 Newburgh Senior Center opens on Jefferson Street 1892 Town leases Overlook Park from Army Corps of Engineers 1893 ES&N Railway Company discontinued service 1894 Town acquires 11 of 16 lots that eventually will make up Kiwanis Community Playground 1895 Last class graduated from Newburgh High School 1898 Evansville, Suburban and Newburgh (ES&N) Railway Company discontinued service 1899 Test place from Newburgh Bodomes a Sister Community with Newburgh, Burscough, Lancashire, United Kingdom 1898 Highway 662 abandoned by state, renamed French Island Trail, Newburgh established a Historic Preservation District and the Fortress of Fun was built 1899 Veterans Monument land is purchased by the Town 1899 Town leases Overlook Park from Army Corps of Engineers 2005 Town Hall moves to 23 West Jennings Street, 200 State Street becomes a rental facility known as Preservation District and the Fortress of Fun was built 2008 Newburgh Police move to 527 State Street 2009 Town Hall moves to 23 West Jennings Street, 200 State Street becomes a rental facility known as Preservation District and the Fortress of Fun was built 2009 Newburgh Riverfront Walkway dedicated 2009 Town leases Overlook Park from Army Corps of Engineers 2009 Town Hall moves to 23 West Jennings Street, 200 State Street becomes a rental facility known as Preservation District and the Fortress of Fun was built 2		Indiana	1993	
Church begins Construction of Plank Road from Newburgh to Boonville is complete Newburgh raided by Confederate forces on July 18th, the first Confederate raid in Indiana 1867 Delaney Academy moves to Illinois 1868 Newburgh School opened on Monroe Street 1880 First class graduated from Newburgh High School 1881 Evansville, Suburban and Newburgh (ES&N) Railway Company organized 1897 First public library in Warrick County established in Newburgh 1916 Newburgh received \$10,000 from Carnegie Foundation for construction of a new library 1928 U.S. Lock #47 built at Newburgh by U.S. Army Corps of Engineers 1930 ES&N Railway Company discontinued service 1944 Town acquires 11 of 16 lots that eventually will make up Kiwanis Community Playground 1957 Town acquires 3 additional lots for Kiwanis Community Playground 1959 Last class graduated from Newburgh High School 2002 Rivertown Trail Phase II is completed 2015 Rivertown Trail Phase III is completed 2016 Pierst elaes graduated from Newburgh High School 2020 Rivertown Trail Phase III is completed 2021 Last class graduated from Newburgh High School 2021 Revenuence Hall Reveryation 2031 Righdom 1998 Highway 662 abandoned by state, renamed French Island Trail, Newburgh established a Historic Preservation District and the Fortress of Fun was built 2040 Newburgh Riverfront Walkway dedicated 2040 Newburgh Police move to 527 State Street 2005 Town leases Overlook Park from Army Corps of Engineers 2006 Engineers 2007 Engineers 2008 Rivertown Trail Phase I is completed Expansion of Newburgh Historic Districts 2017 Newburgh Riverfront Walkway dedicated 2018 Newburgh Riverfront Walkway dedicated 2019 Newburgh Police move to 527 State Street 2005 Town Hall moves to 23 West Jennings Street, 2006 Engineers 2007 Engineers 2008 Rivertown Trail Phase I is completed Expansion of Newburgh Historic Districts 2018 Newburgh Riverfront Walkway dedicated 2019 Newburgh Riverfront Walkway dedicated 2010 Newburgh Riverfront Walkway dedicated 2010 Newburgh Riverfront Walkway dedicated 2016 Engineers	1846	•		(SE corner State and Water Street)
1852 Construction of Plank Road from Newburgh to Boonville is complete 1862 Newburgh raided by Confederate forces on July 18th, the first Confederate raid in Indiana Delaney Academy moves to Illinois 1868 Newburgh School opened on Monroe Street 1880 First class graduated from Newburgh High School 1881 Evansville, Suburban and Newburgh (ES&N) Railway Company organized 1897 First public library in Warrick County established in Newburgh 1916 Newburgh received \$10,000 from Carnegie Foundation for construction of a new library U.S. Lock #47 built at Newburgh by U.S. Army Corps of Engineers 1930 ES&N Railway Company discontinued service 1944 Town acquires 11 of 16 lots that eventually will make up Kiwanis Community Playground 1955 Town acquires 3 additional lots for Kiwanis Community Playground 1951 Last class graduated from Newburgh High School 1952 Last class graduated from Newburgh High School 1953 Eight class graduated from Newburgh High School 1954 Light graduated from Newburgh High School 1955 Pint class graduated from Newburgh High School 1956 Pint class graduated from Newburgh High School 1956 Pint class graduated from Newburgh High School 205 Revenue Gea abandoned by state, renamed French Island Trail, Newburgh established a Historic Preservation District and the Fortress of Fun was built 2062 Newburgh Riverfront Walkway dedicated 2063 Newburgh Police move to 527 State Street 2064 Newburgh Senior Center opens on Jefferson Street 2065 Town Hall moves to 23 West Jennings Street, 200 State Street becomes a rental facility known as Preservation Hall and Veterans Monument is dedicated 2075 Town acquires 11 of 16 lots that eventually will make up Kiwanis Community Playground 2086 Rivertown Trail Phase II is completed 2090 Expensive to Plank Preservation Preservation District and the Fortress of Fun was built 2094 Veterans Monument land is purchased by the Town 2001 Newburgh Riverfront Walkway dedicated 2005 Town leases Overlook Park from Army Corps of Engineers 2006 Town Hall moves to 23 West Jennings Street, 2008	1851	Construction on Cumberland Presbyterian	1994	Newburgh becomes a Sister Community with
Boonville is complete Newburgh raided by Confederate forces on July 18th, the first Confederate raid in Indiana 1867 Delaney Academy moves to Illinois 1868 Newburgh School opened on Monroe Street 1880 First class graduated from Newburgh High School 1881 Evansville, Suburban and Newburgh (ES&N) Railway Company organized 1897 First public library in Warrick County established in Newburgh received \$10,000 from Carnegie Foundation for construction of a new library U.S. Lock #47 built at Newburgh by U.S. Army Corps of Engineers 1930 ES&N Railway Company discontinued service 1944 Town acquires 11 of 16 lots that eventually will make up Kiwanis Community Playground (524 Filmore St) 1945 Town acquires 3 additional lots for Kiwanis Community Playground 1959 Last class graduated from Newburgh High School 2001 Newburgh Riverfront Walkway dedicated 1000 Newburgh Police move to 527 State Street 1000 Newburgh Police move to 527 State Street 1000 Newburgh Senior Center opens on Jefferson 1000 Street 1000 Newburgh Police move to 527 State Street 1000 Newburgh Senior Center opens on Jefferson 1000 Newburgh Police move to 527 State Street 1000 Newburgh Senior Center opens on Jefferson 1000 Newburgh Police move to 527 State Street 1000 Newburgh Senior Center opens on Jefferson 1000 Newburgh Police move to 527 State Street 1000 Newburgh Senior Center opens on Jefferson 1000 Newburgh Police move to 527 State Street 1000 Newburgh Senior Center opens on Jefferson 1000 Newburgh Police move to 527 State Street 1000 Newburgh Senior Center opens on Jefferson 1000 Newburgh Police move to 527 State Street 1000 Newburgh Senior Center opens on Jefferson 1000 Newburgh Police move to 527 State Street 1000 Newburgh Senior Center opens on Jefferson 1000 Newburgh Police move to 527 State Street 1000 Newburgh Senior Center opens on Jefferson 1000 Newburgh Police move to 520 Newburgh Police move to 5		Church begins		Newburgh, Burscough, Lancashire, United
1862 Newburgh raided by Confederate forces on July 18th, the first Confederate raid in Indiana Delaney Academy moves to Illinois 1868 Newburgh School opened on Monroe Street First class graduated from Newburgh High School 1888 Evansville, Suburban and Newburgh (ES&N) Railway Company organized 1897 First public library in Warrick County established in Newburgh 1916 Newburgh received \$10,000 from Carnegie Foundation for construction of a new library Corps of Engineers 1928 U.S. Lock #47 built at Newburgh by U.S. Army Corps of Engineers 1930 ES&N Railway Company discontinued service 1944 Town acquires 11 of 16 lots that eventually will make up Kiwanis Community Playground (524 Filmore St) 1945 Town acquires 3 additional lots for Kiwanis Community Playground 1957 Town acquires the last 2 lots of Kiwanis Community Playground 1959 Last class graduated from Newburgh High School 2001 Newburgh Riverfront Walkway dedicated 2002 Newburgh Police move to 527 State Street 2004 Newburgh Senior Center opens on Jefferson Street 2005 Town leases Overlook Park from Army Corps of Engineers 2006 Town Hall moves to 23 West Jennings Street, 2008 Rivertown Trail Phase II is completed and Veterans Monument is dedicated 2008 Rivertown Trail Phase II is completed 2018 Rivertown Trail Phase II is completed 2019 Rivertown Trail Phase II is completed 2020 Rivertown Trail Phase II is completed 2021 Low Dennis Community Splash Pad Opens 2021 Low Dennis Community Splash Pad Opens	1852	Construction of Plank Road from Newburgh to		Kingdom
July 18th, the first Confederate raid in Indiana 1867 Delaney Academy moves to Illinois 1868 Newburgh School opened on Monroe Street 1880 First class graduated from Newburgh High School 1882 Evansville, Suburban and Newburgh (ES&N) Railway Company organized 1897 First public library in Warrick County established in Newburgh 1916 Newburgh received \$10,000 from Carnegie Foundation for construction of a new library 1928 U.S. Lock #47 built at Newburgh by U.S. Army Corps of Engineers 1930 ES&N Railway Company discontinued service 1944 Town acquires 11 of 16 lots that eventually will make up Kiwanis Community Playground (524 Filmore St) 1945 Town acquires 3 additional lots for Kiwanis Community Playground 1957 Town acquires the last 2 lots of Kiwanis Community Playground 1958 Last class graduated from Newburgh High School 2001 Newburgh Riverfront Walkway dedicated 2002 Newburgh Police move to 527 State Street 2004 Newburgh Senior Center opens on Jefferson Street 2005 Town leases Overlook Park from Army Corps of Engineers 2006 State Street becomes a rental facility known as Preservation Hall and Veterans Monument is dedicated 2007 Expansion of Newburgh Historic Districts 2018 Newburgh Community Player Of Newburgh Historic Districts 2018 Newburgh Community Pool Closes after 45 years of service 2020 Rivertown Trail Phase II is completed 2021 Expansion of Newburgh Historic Districts 2020 Rivertown Trail Phase II is completed 2021 Expansion of Newburgh Historic Districts 2022 Rivertown Trail Phase II is completed 2023 Rivertown Trail Phase II is completed 2024 Department of the form Service Proversion Hall Representing Hall Representing		Boonville is complete	1998	Highway 662 abandoned by state, renamed
 Delaney Academy moves to Illinois Newburgh School opened on Monroe Street First class graduated from Newburgh High School Evansville, Suburban and Newburgh (ES&N) Railway Company organized First public library in Warrick County established in Newburgh Newburgh received \$10,000 from Carnegie Foundation for construction of a new library Corps of Engineers U.S. Lock #47 built at Newburgh by U.S. Army Corps of Engineers ES&N Railway Company discontinued service Town acquires 11 of 16 lots that eventually will make up Kiwanis Community Playground Town acquires 3 additional lots for Kiwanis Community Playground Town acquires the last 2 lots of Kiwanis Community Playground Last class graduated from Newburgh High School Einst aleas graduated from Newburgh High School First tales graduated from Newburgh High School 	1862	Newburgh raided by Confederate forces on		French Island Trail, Newburgh established
1868 Newburgh School opened on Monroe Street 1880 First class graduated from Newburgh High School 1888 Evansville, Suburban and Newburgh (ES&N) Railway Company organized 1897 First public library in Warrick County established in Newburgh 1916 Newburgh received \$10,000 from Carnegie Foundation for construction of a new library 1928 U.S. Lock #47 built at Newburgh by U.S. Army Corps of Engineers 1930 ES&N Railway Company discontinued service 1944 Town acquires 11 of 16 lots that eventually will make up Kiwanis Community Playground (524 Filmore St) 1945 Town acquires 3 additional lots for Kiwanis Community Playground 1950 Last class graduated from Newburgh High School 1960 Eirst class graduated from Cartle High School 2001 Newburgh Riverfront Walkway dedicated 2002 Newburgh Police move to 527 State Street 2003 Town leases Overlook Park from Army Corps of Engineers 2005 Town Hall moves to 23 West Jennings Street, 2006 State Street becomes a rental facility known as Preservation Hall and Veterans Monument is dedicated 2018 Rivertown Trail Phase II is completed 2019 Last class graduated from Newburgh High School 2020 Rivertown Trail Phase II is completed 2031 Lou Dennis Community Splash Pad Opens 2031 Reservation Hall Representation 2032 Rivertown Trail Phase III is completed 2033 Rivertown Trail Phase III is completed 2043 Rivertown Trail Phase II is completed 2054 Rivertown Trail Phase II is completed 2065 Town Hall Representation 2066 Rivertown Trail Phase II is completed 2067 Rivertown Trail Phase II is completed 2068 Rivertown Trail Phase II is completed 2069 Rivertown Trail Phase II is completed 2060 Rivertown Trail Phase II is completed 2061 Lou Dennis Community Splash Pad Opens		July 18th, the first Confederate raid in Indiana		a Historic Preservation District and the
1880 First class graduated from Newburgh High School 1887 Evansville, Suburban and Newburgh (ES&N) Railway Company organized 1897 First public library in Warrick County established in Newburgh 1916 Newburgh received \$10,000 from Carnegie Foundation for construction of a new library Corps of Engineers 1928 U.S. Lock #47 built at Newburgh by U.S. Army Corps of Engineers 1930 ES&N Railway Company discontinued service 1944 Town acquires 11 of 16 lots that eventually will make up Kiwanis Community Playground (524 Filmore St) 1945 Town acquires 3 additional lots for Kiwanis Community Playground 1957 Town acquires the last 2 lots of Kiwanis Community Playground 1959 Last class graduated from Newburgh High School 1960 Eirst class graduated from Cectle High School 2001 Newburgh Riverfront Walkway dedicated Newburgh Police move to 527 State Street Down and Jefferson Street Town leases Overlook Park from Army Corps of Engineers 2005 Town leases Overlook Park from Army Corps of Engineers 2006 Town leases Overlook Park from Army Corps of Engineers 2007 Town Hall moves to 23 West Jennings Street, 200 State Street becomes a rental facility known as Preservation Hall and Veterans Monument is dedicated 2018 Rivertown Trail Phase II is completed 2019 Expansion of Newburgh Historic Districts 2018 Newburgh Community Pool Closes after 45 years of service 2019 1.84 acres added to Overlook Lease 2020 Preservation Hall Papervation Phase III is completed 2021 Lou Dennis Community Splash Pad Opens 2020 Preservation Hall Papervation Phase III is completed 2021 Lou Dennis Community Splash Pad Opens 2020 Preservation Hall Papervation Phase III is completed 2021 Lou Dennis Community Splash Pad Opens 2020 Preservation Phase III is completed 2021 Preservation Phase III is completed 2021 Lou Dennis Community Splash Pad Opens 2020 Preservation Phase III is completed 2021 Preservation Phase III is completed 2021 Preservation Phase I	1867	Delaney Academy moves to Illinois		Fortress of Fun was built
1880 First class graduated from Newburgh High School 1887 Evansville, Suburban and Newburgh (ES&N) Railway Company organized 1897 First public library in Warrick County established in Newburgh 1916 Newburgh received \$10,000 from Carnegie Foundation for construction of a new library Corps of Engineers 1928 U.S. Lock #47 built at Newburgh by U.S. Army Corps of Engineers 1930 ES&N Railway Company discontinued service 1944 Town acquires 11 of 16 lots that eventually will make up Kiwanis Community Playground (524 Filmore St) 1945 Town acquires 3 additional lots for Kiwanis Community Playground 1957 Town acquires the last 2 lots of Kiwanis Community Playground 1959 Last class graduated from Newburgh High School 1960 Eirst class graduated from Cectle High School 2001 Newburgh Riverfront Walkway dedicated Newburgh Police move to 527 State Street Down and Jefferson Street Town leases Overlook Park from Army Corps of Engineers 2005 Town leases Overlook Park from Army Corps of Engineers 2006 Town leases Overlook Park from Army Corps of Engineers 2007 Town Hall moves to 23 West Jennings Street, 200 State Street becomes a rental facility known as Preservation Hall and Veterans Monument is dedicated 2018 Rivertown Trail Phase II is completed 2019 Expansion of Newburgh Historic Districts 2018 Newburgh Community Pool Closes after 45 years of service 2019 1.84 acres added to Overlook Lease 2020 Preservation Hall Papervation Phase III is completed 2021 Lou Dennis Community Splash Pad Opens 2020 Preservation Hall Papervation Phase III is completed 2021 Lou Dennis Community Splash Pad Opens 2020 Preservation Hall Papervation Phase III is completed 2021 Lou Dennis Community Splash Pad Opens 2020 Preservation Phase III is completed 2021 Preservation Phase III is completed 2021 Lou Dennis Community Splash Pad Opens 2020 Preservation Phase III is completed 2021 Preservation Phase III is completed 2021 Preservation Phase I	1868	Newburgh School opened on Monroe Street	1999	Veterans Monument land is purchased by the
School 1888 Evansville, Suburban and Newburgh (ES&N) Railway Company organized 1897 First public library in Warrick County established in Newburgh 1916 Newburgh received \$10,000 from Carnegie Foundation for construction of a new library 1928 U.S. Lock #47 built at Newburgh by U.S. Army Corps of Engineers 1930 ES&N Railway Company discontinued service 1944 Town acquires 11 of 16 lots that eventually will make up Kiwanis Community Playground (524 Filmore St) 1945 Town acquires 3 additional lots for Kiwanis Community Playground 1957 Town acquires the last 2 lots of Kiwanis Community Playground 1959 Last class graduated from Newburgh High School 2001 Newburgh Riverfront Walkway dedicated Newburgh Police move to 527 State Street 2005 Town leases Overlook Park from Army Corps of Engineers 2006 Town Hall moves to 23 West Jennings Street, 2008 Rivertown Tail Phase I is completed and Veterans Monument is dedicated 2008 Rivertown Trail Phase II is completed 2019 Last class graduated from Newburgh High School 2020 Rivertown Trail Phase III is completed 2031 Newburgh Riverfront Walkway dedicated 2045 Newburgh Police move to 527 State Street 2005 Town leases Overlook Park from Army Corps of Engineers 2006 Rivertown Tail moves to 23 West Jennings Street, 2008 Rivertown Trail Phase I is completed 2017 Expansion of Newburgh Historic Districts 2018 Newburgh Riverfront Walkway dedicated 2004 Newburgh Police move to 527 State Street 2005 Town leases Overlook Park from Army Corps of Engineers 2008 Rivertown Trail Phase I is completed 2019 1.84 acres added to Overlook Lease 2020 Rivertown Trail Phase III is completed 2020 Rivertown Trail Phase II is completed 2020 Rivertown Trail Phase	1880			_ · · · · · · · · · · · · · · · · · · ·
 Evansville, Suburban and Newburgh (ES&N) Railway Company organized First public library in Warrick County established in Newburgh Newburgh received \$10,000 from Carnegie Foundation for construction of a new library Corps of Engineers U.S. Lock #47 built at Newburgh by U.S. Army Corps of Engineers ES&N Railway Company discontinued service Town acquires 11 of 16 lots that eventually will make up Kiwanis Community Playground (524 Filmore St) Town acquires 3 additional lots for Kiwanis Community Playground Town acquires the last 2 lots of Kiwanis Community Playground Last class graduated from Newburgh High School Riest class graduated from Cartle High School Newburgh Police move to 527 State Street Newburgh Senior Center opens on Jefferson Street Town leases Overlook Park from Army Corps of Engineers Town Hall moves to 23 West Jennings Street, 200 State Street becomes a rental facility known as Preservation Hall and Veterans Monument is dedicated Rivertown Trail Phase II is completed Expansion of Newburgh Historic Districts Newburgh Community Pool Closes after 45 years of service 1.84 acres added to Overlook Lease Rivertown Trail Phase III is completed Last class graduated from Newburgh High School Rivertown Trail Phase III is completed Last class graduated from Scatle High School 			2001	Newburgh Riverfront Walkway dedicated
Railway Company organized First public library in Warrick County established in Newburgh Newburgh received \$10,000 from Carnegie Foundation for construction of a new library LS. Lock #47 built at Newburgh by U.S. Army Corps of Engineers ES&N Railway Company discontinued service 1944 Town acquires 11 of 16 lots that eventually will make up Kiwanis Community Playground (524 Filmore St) Town acquires 3 additional lots for Kiwanis Community Playground Town acquires the last 2 lots of Kiwanis Community Playground Town acquires the last 2 lots of Kiwanis Community Playground Town acquires the last 2 lots of Kiwanis Community Playground Town acquires the last 2 lots of Kiwanis Community Playground Town acquires the last 2 lots of Kiwanis Community Playground Town acquires the last 2 lots of Kiwanis Community Playground Town acquires the last 2 lots of Kiwanis Community Playground Town acquires the last 2 lots of Kiwanis Community Playground Town acquires the last 2 lots of Kiwanis Community Playground Town acquires the last 2 lots of Kiwanis Community Playground Town Hall moves to 23 West Jennings Street, 2005 Town Hall moves to 23 West Jennings Street, 2008 Rivertown Trail Phase I is completed and Veterans Monument is dedicated Pilmore St) Expansion of Newburgh Historic Districts Newburgh Centro Park from Army Corps of Engineers Town Hall moves to 23 West Jennings Street, 2008 Rivertown Trail Phase I is completed and Veterans Monument is dedicated Pilmore St) Expansion of Newburgh Historic Districts Newburgh Centro Park from Army Corps of Engineers Town Hall moves to 23 West Jennings Street, 2008 Rivertown Trail Phase I is completed and Veterans Monument is dedicated Pilmore St) Expansion of Newburgh Historic Districts Newburgh Senior Centro Park from Army Corps of Engineers Town Hall moves to 23 West Jennings Street, 2008 Rivertown Trail Phase II is completed to Veterans Monument is dedicated Pilmore St) Park Jene Mark Historic Districts Newburgh Senior Centro Park from Army Corps	1888	Evansville, Suburban and Newburgh (ES&N)		•
First public library in Warrick County established in Newburgh Newburgh received \$10,000 from Carnegie Foundation for construction of a new library 1928 U.S. Lock #47 built at Newburgh by U.S. Army Corps of Engineers 1930 ES&N Railway Company discontinued service 1944 Town acquires 11 of 16 lots that eventually will make up Kiwanis Community Playground (524 Filmore St) 1955 Town acquires 3 additional lots for Kiwanis Community Playground 1957 Town acquires the last 2 lots of Kiwanis Community Playground 1959 Last class graduated from Newburgh High School 1960 First eless graduated from Costle High School Street 2005 Town leases Overlook Park from Army Corps of Engineers 1060 Town Hall moves to 23 West Jennings Street, 2006 Town Hall moves to 23 West Jennings Street, 2008 Rivertown as Preservation Hall and Veterans Monument is dedicated 2018 Rivertown Trail Phase II is completed 2019 Last class graduated from Newburgh High School 2020 Rivertown Trail Phase III is completed 2021 Lou Dennis Community Splash Pad Opens 2021 Rivertown Trail Phase III is completed 2022 Rivertown Trail Phase III is completed 2023 Rivertown Trail Phase III is completed 2024 Rivertown Trail Phase III is completed 2025 Rivertown Trail Phase III is completed 2026 Rivertown Trail Phase III is completed 2027 Rivertown Trail Phase III is completed 2028 Rivertown Trail Phase III is completed 2029 Rivertown Trail Phase III is completed 2020 Rivertown Trail Phase III is completed 2021 Lou Dennis Community Splash Pad Opens				
established in Newburgh Newburgh received \$10,000 from Carnegie Foundation for construction of a new library 1928 U.S. Lock #47 built at Newburgh by U.S. Army Corps of Engineers 1930 ES&N Railway Company discontinued service 1944 Town acquires 11 of 16 lots that eventually will make up Kiwanis Community Playground (524 Filmore St) 1945 Town acquires 3 additional lots for Kiwanis Community Playground 1957 Town acquires the last 2 lots of Kiwanis Community Playground 1958 Last class graduated from Newburgh High School 1960 First class graduated from Castle High School 2005 Town leases Overlook Park from Army Corps of Engineers 1906 Town Hall moves to 23 West Jennings Street, 200 State Street becomes a rental facility 2008 Rivertown Trail Phase I is completed and Veterans Monument is dedicated 2018 Rivertown Trail Phase II is completed 2019 1.84 acres added to Overlook Lease 2020 Rivertown Trail Phase III is completed 2021 Lou Dennis Community Splash Pad Opens 2021 Lou Dennis Community Splash Pad Opens 2022 Preceivation Hall Represented	1897		•	2
1916 Newburgh received \$10,000 from Carnegie Foundation for construction of a new library 1928 U.S. Lock #47 built at Newburgh by U.S. Army Corps of Engineers 1930 ES&N Railway Company discontinued service 1944 Town acquires 11 of 16 lots that eventually will make up Kiwanis Community Playground (524 Filmore St) 2008 Rivertown Trail Phase I is completed and Veterans Monument is dedicated 2008 Rivertown Trail Phase II is completed 2017 Expansion of Newburgh Historic Districts Newburgh Community Pool Closes after 45 years of service 2019 Last class graduated from Newburgh High School 2020 Rivertown Trail Phase III is completed 2030 Rivertown Trail Phase III is completed 2040 Rivertown Trail Phase III is completed 2050 Rivertown Trail Phase III is completed 2060 Rivertown Trail Phase II is completed 2060 Rivertown Trail Phase III is completed 2061 Rivertown Trail Phase II is completed 2061 Rivertown	,	= *	2005	
Foundation for construction of a new library U.S. Lock #47 built at Newburgh by U.S. Army Corps of Engineers ES&N Railway Company discontinued service Town acquires 11 of 16 lots that eventually will make up Kiwanis Community Playground (524 Filmore St) Town acquires 3 additional lots for Kiwanis Community Playground Town acquires the last 2 lots of Kiwanis Community Playground Last class graduated from Newburgh High School Town Hall moves to 23 West Jennings Street, 200 State Street becomes a rental facility known as Preservation Hall and Veterans Monument is dedicated Veterans Monument is dedicated Rivertown Trail Phase II is completed Expansion of Newburgh Historic Districts Newburgh Community Pool Closes after 45 years of service 184 acres added to Overlook Lease Rivertown Trail Phase III is completed 2010 Lou Dennis Community Splash Pad Opens Preservation Hall moves to 23 West Jennings Street, 200 State Street becomes a rental facility known as Preservation Hall and Veterans Monument is dedicated Veterans Monument is dedicated Veterans Monument is dedicated Polity Expansion of Newburgh Historic Districts Newburgh Community Pool Closes after 45 years of service Lou Dennis Community Splash Pad Opens	1016	S .	_000	· -
1928 U.S. Lock #47 built at Newburgh by U.S. Army Corps of Engineers ES&N Railway Company discontinued service 1944 Town acquires 11 of 16 lots that eventually will make up Kiwanis Community Playground (524 Filmore St) Town acquires 3 additional lots for Kiwanis Community Playground Town acquires the last 2 lots of Kiwanis Community Playground Town acquires the last 2 lots of Kiwanis Community Playground Last class graduated from Newburgh High School 200 State Street becomes a rental facility known as Preservation Hall and Veterans Monument is dedicated Rivertown Trail Phase II is completed Expansion of Newburgh Historic Districts Newburgh Community Pool Closes after 45 years of service 1.84 acres added to Overlook Lease Rivertown Trail Phase III is completed years of service 1.84 acres added to Overlook Lease 2020 Rivertown Trail Phase III is completed Lou Dennis Community Splash Pad Opens Reconvention Hall Representation Hal	1910	•	2006	8
Corps of Engineers ES&N Railway Company discontinued service Town acquires 11 of 16 lots that eventually will make up Kiwanis Community Playground (524 Filmore St) Town acquires 3 additional lots for Kiwanis Community Playground Town acquires the last 2 lots of Kiwanis Community Playground Town acquires the last 2 lots of Kiwanis Community Playground Last class graduated from Newburgh High School First class graduated from Costle High School Procept vation Hall and Veterans Monument is dedicated Rivertown Trail Phase II is completed Rivertown Trail Phase II is completed years of service 1.84 acres added to Overlook Lease Rivertown Trail Phase III is completed years of service Lou Dennis Community Splash Pad Opens	1028	· · · · · · · · · · · · · · · · · · ·	_000	
1930 ES&N Railway Company discontinued service 1944 Town acquires 11 of 16 lots that eventually will make up Kiwanis Community Playground (524 Filmore St) 1945 Town acquires 3 additional lots for Kiwanis Community Playground 1957 Town acquires the last 2 lots of Kiwanis Community Playground 1959 Last class graduated from Newburgh High School 1960 First aloss graduated from Costle High School 1960 First aloss graduated from Costle High School 2008 Rivertown Trail Phase I is completed and Veterans Monument is dedicated Rivertown Trail Phase II is completed Rivertown Trail Phase II is completed years of service 2019 1.84 acres added to Overlook Lease 2020 Rivertown Trail Phase III is completed Lou Dennis Community Splash Pad Opens Reservation Hell Repowertion	1940			•
Town acquires 11 of 16 lots that eventually will make up Kiwanis Community Playground (524 Filmore St) Town acquires 3 additional lots for Kiwanis Community Playground Town acquires the last 2 lots of Kiwanis Community Playground Town acquires the last 2 lots of Kiwanis Community Playground Last class graduated from Newburgh High School Town acquires the last 2 lots of Kiwanis Community Playground Last class graduated from Newburgh High School Town acquires 11 of 16 lots that eventually will accommunity Playground (524 Kivertown Trail Phase I is completed and Veterans Monument is dedicated Expansion of Newburgh Historic Districts Newburgh Community Pool Closes after 45 years of service 1957 Rivertown Trail Phase I is completed and Veterans Monument is dedicated Expansion of Newburgh Historic Districts Newburgh Community Pool Closes after 45 years of service 2019 Rivertown Trail Phase I is completed Expansion of Newburgh Historic Districts Newburgh Community Pool Closes after 45 years of service 2019 Rivertown Trail Phase I is completed Expansion of Newburgh Historic Districts Newburgh Community Pool Closes after 45 years of service 2019 Last class graduated from Newburgh High School	1000	•		
make up Kiwanis Community Playground (524 Filmore St) Town acquires 3 additional lots for Kiwanis Community Playground Town acquires the last 2 lots of Kiwanis Community Playground Town acquires the last 2 lots of Kiwanis Community Playground Last class graduated from Newburgh High School First class graduated from Cogtle High School Procept First class graduated from Cogtle High School Town acquires the last 2 lots of Kiwanis Community Playground Last class graduated from Newburgh High School Procept First class graduated from Cogtle High School		· - ·	2008	
Filmore St) 1945 Town acquires 3 additional lots for Kiwanis Community Playground 1957 Town acquires the last 2 lots of Kiwanis Community Playground 1959 Last class graduated from Newburgh High School 1960 First class graduated from Cogtle High School 2011 Rivertown Trail Phase II is completed Expansion of Newburgh Historic Districts Newburgh Community Pool Closes after 45 years of service 2019 1.84 acres added to Overlook Lease 2020 Rivertown Trail Phase III is completed 2020 Rivertown Trail Phase III is completed 2020 Lou Dennis Community Splash Pad Opens	1944	·	2000	-
 Town acquires 3 additional lots for Kiwanis Community Playground Town acquires the last 2 lots of Kiwanis Community Playground Last class graduated from Newburgh High School Expansion of Newburgh Historic Districts Newburgh Community Pool Closes after 45 years of service 1.84 acres added to Overlook Lease Rivertown Trail Phase III is completed Lou Dennis Community Splash Pad Opens 		_	0011	
Community Playground 1957 Town acquires the last 2 lots of Kiwanis Community Playground 1959 Last class graduated from Newburgh High School School 2018 Newburgh Community Pool Closes after 45 years of service 2019 1.84 acres added to Overlook Lease 2020 Rivertown Trail Phase III is completed 2021 Lou Dennis Community Splash Pad Opens 2020 Proservation Hell Penavotion	40.5-	·		
Town acquires the last 2 lots of Kiwanis Community Playground 1959 Last class graduated from Newburgh High School School 2019 1.84 acres added to Overlook Lease 2020 Rivertown Trail Phase III is completed 2021 Lou Dennis Community Splash Pad Opens 2020 Processor Hell Representation	1945	_	•	-
munity Playground 1959 Last class graduated from Newburgh High School 2019 1.84 acres added to Overlook Lease 2020 Rivertown Trail Phase III is completed 2021 Lou Dennis Community Splash Pad Opens 2021 Processor Hell Repovertion			2018	· ·
1959 Last class graduated from Newburgh High School 2020 Rivertown Trail Phase III is completed 2021 Lou Dennis Community Splash Pad Opens 2020 Processor Hell Penavotion	1957			•
School 2021 Lou Dennis Community Splash Pad Opens 2020 Proception Hell Penavation				
1060 First along graduated from Coatle High School 2000 Programation Hell Penavation	1959			
1960 First class graduated from Castle High School 2022 Preservation Hall Renovation				·
	1960	First class graduated from Castle High School	2022	Preservation Hall Renovation 14

14

INLAND WATERWAYS DEVELOPMENT HITS CLOSER HOME

CLOSEUP OF NEWBURG DAM MECHANISM





Look closely at this picture. It may easily be your last chance to glimpse the heaviest part of the Newburg dam. Won't be long and it will all be under water and then there'll be nothing to see.

View at the left shows a section of the dam completed with the river kept out from all sides by means of coffer dams. A closeup of what makes the dam a distinct of water, is to be had at the right of the picture. When the water level is high enough for boats to pass the wickets seen above, lie flat in the bottom of the river. When it is desired to raise the level of the river, the wickets are raised by means of floating derricks equipped with books. The wickets are about four feet wide by 12

Newburgh officials break ground on Lou Dennis Park renovations





at historic district map

Newburgh gets a look

Peacocks startling Newburgh drivers



THE COURIE

Newburgh fire's cause unknown; arson not ruled out by officials

Misc. Newspaper Clippings

Newburgh Dam 1927 Fire

1976 Peacocks 1988 Historic District 1998

Walkway 2001 Lou Dennis 2020

LEARN MORE ABOUT MS4

MS4 stands for Municipal Separate Storm Sewer Systems

MS4s are defined as a conveyance or system of conveyances owned by a state, city, town, or other public entity that discharges to waters of the United States and is designed or used for collecting or conveying stormwater. Regulated conveyance systems include roads with drains, municipal streets, catch basins, curbs, gutters, storm drains, piping, channels, ditches, tunnels, and conduits. It does not include combined sewer overflows and publicly owned treatment works.

The federal Clean Water Act requires stormwater discharges from certain types of urbanized areas to be permitted under the National Pollutant Discharge Elimination System (NPDES) program. In 1990, Phase I of these requirements became effective, and municipalities with a population served by a municipal separate storm sewer system (MS4) of 100,000, or more, were regulated. In 1999, Phase II became effective, and any entity responsible for an MS4 conveyance, regardless of population size, could potentially be regulated.

The Town of Newburgh is a regulated and permitted MS4 community and has an MS4 Coordinator and an MS4 Operator. A report showing the progress Newburgh has made in developing and implementing local storm water programs is sent to IDEM each year.

Keeping Leaves Out of Storm Drains



Leaves in storm drains can cause trouble for homeowners, stormwater systems and water quality. The leaves can mat across the storm drain and block water flow, causing water to back up

on the street. Storm drain backup is a common cause of lawn and basement flooding, which can occur repeatedly if not regularly cleaned.

Poor water quality is another example of the damage that leaves within a storm drain can cause. As the rain flows through the piles of leaves, phosphorous quickly leaches out of the leaves. Too much phosphorus in the water can lead to algae blooms, green and smelly water and can also lower the oxygen level in the water. Low oxygen in the water is bad for plants and animals that live in our streams and river.

While raking leaves in your yard, make sure to rake or blow leaves out of the street, especially before a storm. Storm drains are a crucial part of the stormwater system and it is important to keep them clear of leaves and other debris.

If you have a stormwater issue, please contact Tavi Wydicks at twydicks@newburgh-in.gov or call 812-853-1720 x 1.

STORM DRAINS



In 2017, storm drain markers were placed on all storm drains in the Town. These markers are to make everyone aware that what you put down these storm drains ends up in our waterways and could pollute the Ohio River.

The markers are a federally mandated minimum control measure that comply with MS4 requirements and enforced by IDEM (The Indiana Department of Environmental Management).

The storm drain markers are paid for by tax dollars and are property of the Town of Newburgh. They are not to be tampered with or illegally removed

They are not to be removed.

If you notice a storm drain without a marker please email the MS4 Coordinator, Tavi Wydicks, at twydicks@newburgh-in.gov.

OHIO RIVER SWEEP CALLING ALL VOLUNTEERS!

The Ohio River Sweep is an annual, volunteer cleanup that extends the entire length of the Ohio River. Volunteers from the six states, which border the Ohio River, remove litter at multiple locations along the Ohio River and many of its tributaries.

Although it used to be a one day event, Ohio River Sweep has now changed to a full season.

The Town of Newburgh has setup the following dates and times for cleanup. If you, your family or group is interested in any of these dates, please email Andrea Balboni at abalboni@newburgh-in.gov.

Tuesday, June 6th Thursday, July 6th Saturday, August 5th 10AM to 12PM 3PM to 5PM 8AM to 11AM

Town Council would like to thank ORSANCO for coordinating this event each year, the Town Staff

who plan and work our events and to all of the volunteers that help remove debris found along our banks.





Commonwealth Engineers, Inc. and the Town of Newburgh were recognized for an American Council of Engineering Companies (ACEC) State Finalist Award for Engineering Excellence, for the work completed on the Lift Station No. 2 Sub Basin Recalibration Study.

Newburgh's Sewer Utility used a proactive approach and persistence, which ended in remarkable results. The Lift Station 2 sub-basin Recalibration Study showed a reduction in what could have been \$8.8 million in capital improvement projects. Previously, a hydraulic model identified existing system deficiencies and future growth impacts on the system. The master plan summarized and identified the Lift Station 2 sub-basin as a high risk for sanitary sewer overflows. The Utility targeted high-risk areas to determine the cause, which led to finding a major direct source contributor exposed in a ditch, which was repaired in house by the Utility. The Utility had also been completing many small point repairs on the system and completed one large capital improvement project to reduce inflow and infiltration into the system. This capital project, Forest Park Project, included the Engineer, Town and Utility working in unison on the Town's CCMG project in which failing lines and structures were replaced. The results of the improvements and repairs reduced environmental impacts and minimized operations and maintenance on the Utility. Congratulations Newburgh Sewer and Commonwealth Engineers Inc. on this prestigious award. The Award Ceremony will be held on Thursday, April 27, 2023 in Indianapolis.





WASTEWATER TREATMENT FACILITY

NEWBURGH ACCEPTS STATE SEWER AWARD

The Town of Newburgh Wastewater Treatment Facility received the George Burke Jr. Safety Award on October 27, 2022. The George Burke Jr. Safety Award is one the most prestigious awards a wastewater treatment facility can receive regarding plant safety. The purpose of the George Burke Jr. Safety Award is to encourage an active and effective safety program in municipal and industrial wastewater facilities.

This was the first time Newburgh has received the George Burke Jr. Safety Award, but not the first award for the treatment facility. The Wastewater Treatment Facility have won several awards including the Lavatory Excellence Award from Indiana Water Environment Association for seventeen (17) straight years and the Safety Excellence Award from Indiana Water Environment Association (IWEA) for five (5) straight years.





Splash Pad Rules

- Use at your own risk
- All children under the age of 13 must have adult supervision
- Proper swim attire is required
- Water shoes are required
- Swim diapers required for infants and children in diapers
- No toys, floats or chairs in the water spray area
- Running, jumping and horse play are prohibited
- No jumping off of benches or boulders
- No climbing on spray equipment
- No bikes, scooters, skateboards, skates or rollerblades
- · Pets, food, gum, glass objects, soaps are not permitted
- Tobacco usage is not permitted
- Water is chlorinated and recirculated through a filtration system—DO NOT DRINK
- Do not sit, stand, cover or block any water jets
- For your safety the splash pad is under video camera surveillance and is regularly monitored
- Splash Pad must be vacated at the first sign of thunder or lightning
- Patron refusing to obey posted rules are subject to removal from premises
- All other park rules apply

Opening Day May 25, 2023

Hours of Operation

Monday Closed for Maintenance

Tuesday—Sunday 10:00 AM—7:00 PM



Splash pad may be closed at any time due to weather, maintenance or other operational concerns

PLAYGROUND EQUIPMENT AND GROUND SURFACES CAN GET HOT

According to AccuWeather, air does not have to be hot in order for equipment and ground surfaces to heat up and cause burns. While metal equipment is typically thought of as a main threat, some plastics and rubbers as well as concrete have the potential to become hot enough to burn a child's skin.

The United States Consumer Product Safety Commission (CPSC) listed the following safety precautions to reduce your child's risk of burns:

- Always be aware of the sun and weather conditions
- Always check the temperature of the equipment and surface
- Remember that playground equipment, as well as playground surfacing, may cause burns
- Remember, a young child's skin will burn faster than an adult's skin
- Always dress your children in appropriate clothing
- Always watch your children while on the playground

CAUTION
Playground
Equipment
May Be
HOT

PARK HOURS

The Parks Board wants to remind everyone that the Newburgh Parks are open from dawn to dusk.





Rivertown Trail

Enjoy Your Trail

Please be courteous to fellow trail users

- Open dawn to dusk
- Stay in public access areas
- Respect private property
- Bicyclists yield to pedestrians and give audible warning and slow down before passing others
- Helmets are recommended for all bicycle riders
- Stop and look at all street crossings
- No motorized vehicles allowed except ADA equipment
- Dogs on leash under owner's control at all times
- Clean up after pets
- Respect the beauty of the trail

All Trail Users:

Travel on the Right

Pass on the Left

Call Out when Passing



Support Park Pals

Park Pals is a non-profit organization established to enhance the public's enjoyment of the Newburgh public parks along with preserving, protecting and growing the parks. Park Pals is an extension of the Newburgh Parks Board which strives to preserve, protect and manage natural, historical, and recreational resources and facilities in order to offer leisure activities and programming for all citizens.




Newburghparkpals.org



(**f**) newburghparkpals



newburgh_park_pals





Rent PRESERVATION HALL





LOCKMASTER COTTAGES

Old Lock and Dam Park

- 3 Bedrooms Sleeps Eight (8) Murphy Bed
- Kitchen and Living Room
 Two Bathrooms
- Fully ADA Accessible Scenic Views of Ohio River



The perfect outdoor venue for your next event

Allen Family Amphitheater

Located in Old Lock and Dam Park 600 State Route 662 Newburgh, IN 47630



Rent the Old Lock and Dam Control Building No. 47



Perfect for Showers, Reunions, Events and Meetings

RENTAL CONTACTS

Facilities Department

Kelley Gustafson

Civil Town Assistant Rental Coordinator 812-853-1720 x 4 kgustafson@newburgh-in.gov

Andrea Balboni

Facilities Coordinator 812-853-1720 x 4 abalboni@newburgh-in.gov



TIPS TO AVOID GETTING SCAMS

USE CAUTION WHILE OPENING EMAIL ATTACHMENTS



Spamming emails are frequently used by cybercriminals to distribute viruses. They transmit infected attachments through emails to a large number of victims. When the virus is opened and run, it might install itself in the background and begin its activity.

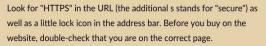


YOU SHOULD NOT BELIEVE EVERYTHING YOU SEE

Scammers are skilled at impersonating government seals, typefaces, and other characteristics. Just because a website or email appears to be official does not guarantee it is. Caller ID is frequently faked. Learn more about how to avoid impostor scams.

BEFORE YOU CHECK OUT, BE SURE YOUR ONLINE PURCHASE IS SAFE

11111111111///





WHEN INTERACTING WITH SOMEBODY YOU'VE MET ONLINE, EXERCISE EXTREME CARE.

Never give out your personal information to someone who has approached you unexpectedly, whether by phone, email, social media, or even at your front door.

RESIST THE NEED TO RESPOND QUICKLY

Shady actors will usually try to make you believe that something is rare or only available for a limited period. They urge victims to make a choice straight away rather than thinking about it or consulting with family, friends, or financial consultants.



BE WARY OF WHAT YOU POST ON SOCIAL MEDIA

Consider connecting with just those you know. Examine all social media and internet accounts' privacy settings. Because imposters know so much about their prey, they can often pass themselves off as friends or family members.

SIGNS WITHIN PUBLIC RIGHT OF WAY



Pursuant to IC 9-21-4-6 and the Newburgh Code of Ordinances Section 157.196, private signs, including political signs are prohibited within the right of way. Please note that signs placed within

the public right of way may be removed by the Town staff without prior notice. Town personnel generally remove signs from the right of way as they are encountered in normal street maintenance activities. Removed signs will be taken to the Town Maintenance Facility located at the corner of First and Polk Street where they can be picked up.

PUBLIC TRANSPORTATION

Ride Solution operates the WATS bus routes that connect with the Evansville METS transportation system. No advance scheduling required. Just get on board at any of the stops.

- •The fare is \$1.00 per person.
- •60 years & over is \$0.50 per person.
- •Children 6 years & under ride free with a paid adult.
- •Door-to-Door service available in the WATS service region.

To download a route map or to learn more about Door-to Door service visit www.ridesolution.org.





STREETLIGHT OUT?


Help us keep the streets safe and well lit. If you see a streetlight not working properly, please let us know!

Choose one of the methods below to report a light out:

- Call Town Hall at 812-853-1720
- Email Andrea Balboni at abalboni@newburgh-in.gov

Tell us the following information:

- Location of the streetlight
- Some streetlights have identification numbers; if possible please tell us the ID number
- Issue with the streetlight (is it out, blinking, turning on at wrong time, etc.)
- Your contact information



5 TIPS TO IDENTIFY MISINFORMATION



What is Misinformation?

The term 'misinformation' is defined as 'incorrect or misleading information' and is false information that is spread, regardless of whether there is intent to mislead. Misinformation is also knowns as fake news and is often sensational in nature and presented as if it were real news.

1

Check the Source

Ask yourself the following questions when checking the source. Does the web address (url) look correct? Is the source from a government, educational institution or other credible source? Has the website, article or post been recently updated?

2

Evaluate the Emotion

Misinformation is designed to get an emotional response from the reader. Fake news uses clickbait or sensational type headlines to get readers to click and influence towards a certain opinion. What was your initial reaction to reading the headline?

3

Find Multiple Sources

Make sure there is enough evidence to support the facts. Check multiple sources to see if they can corroborate or support the information. Find three additional credible sources to verify the credibility of the information provided.

4

Use a Critical Eye

Check the source to see if there are any misspelled words, grammatical errors or incorrect dates. Do a quick background search on the author or organization of the source to make sure they are qualified to be writing about the topic.

5

Check the Content

Think about the following when reading the content being shared. What is the purpose of the information? If the source is editorial, it will contain the author's opinion. If the source is satirical, the content is meant to be humorous and not taken for factual.

The Town of Newburgh Facebook page and website are the official sources for Town news. If you ever have a concern or question, please contact Town Hall at 812-853-1720.

Newburgh Neighbor Residential Grant Program

The Newburgh Neighbor Residential Grant Program is a matching grant program that assists property owners in restoring and rehabilitating homes within the Newburgh Historic Districts. Grants are limited to exterior preservation, restoration, or rehabilitation of homes.

Indiana Office of Community & Rural Affairs Historic Renovation Grant Program

Applicants with an eligible historic commercial structure have the opportunity to apply for project funding between \$5,000 and \$100,000 at a maximum request of 50 percent of the total eligible project cost. Eligible applicants include non-profits, individuals, partnerships, firms, associations, joint ventures, limited liability companies, corporation or non-profit affordable housing organization.

For guidelines on both grant programs and applications visit the town website at www.newburgh-in.gov, select Historic Preservation from the top bar and scroll down to Grants.

Newburgh Neighbor Grant Freedom Trail

The Newburgh Neighbor Residential Grant Program would like to offer you the opportunity to show your support for our Armed Forces; past, present, and future; by sponsoring a flag along our "Freedom Trail".

The Freedom Trail will be back in 2023 for Memorial Day, Independence Day, Labor Day and Veterans Day.

Each sponsor will have their name, along with up to three lines of text, printed and attached to the flag pole. The flags will be displayed at



the Old Lock and Dam Park and will be flown for at least one week surrounding each of four holidays. Flags are \$50.00 each and all proceeds will benefit the Newburgh Neighbor Grant Program.

If you would like to honor the military service member in your life by sponsoring a flag along the freedom trail, please email Tavi Wydicks at twydicks@newburgh-in.gov for a sponsorship form.

Town of Newburgh

23 W. Jennings Street P.O. Box 6 Newburgh, IN 47629 Phone: 812-853-1720 Fax: 812-853-1729

We are on the Web!

For the latest Newburgh information, meeting minutes and agenda, visit the

Town website

www.newburgh-in.com



Council Meetings

Town Council Meetings are held in the William F. Kavanaugh Council Chambers in Town Hall at 5:30 p.m. on the 2nd and 4th Wednesday of each month.

Apr. 12	Apr. 26
May 10	May 24
June 14	June 28
July 12	July 26
Aug. 9	Aug. 23
Sept. 13	Sept. 27
Oct. 11	Oct. 25
Nov. 8	Nov. 22
Dec. 13	Dec. 27
Jan. 10	Jan. 24

Newburgh News of Note is a biannual publication of the Town of Newburgh. It is delivered to residents of the Town to provide information for greater access to, and input on the operation of governmental services.



Town Hall Closings

April 7—Good Friday

May 2—Primary Election Day

May 29—Memorial Day

June 19—Juneteenth

July 4—Independence Day

September 4—Labor Day

November 7—Election Day

November 10—Veterans Day

November 23—Thanksgiving

November 24—Day After Thanksgiving